Table of Contents



©JHOD

Local Organizing Committee	2
Sponsor List	3
Conference Themes	4
Keynote Presentations	5
Venue	7
Floor Plan	8
ICC2019 Joint Activities	11
International Cartographic Exhibition	12
Barbara Petchenik Children's World Map Drawing Competition	12
International Technical-Commercial Exhibition	13
Technical Tour	14
Social Program	15
Post Congress Tour	16
Program at a Glance	17
Scientific Program at a Glance	18
Program	20
Commission Business Meeting	59

Local Organizing Committee

President

Takashi Morita (Hosei University)

Secretary general

Yoshiki Wakabayashi (Tokyo Metropolitan University)

Vice-secretary general

Masatoshi Arikawa (Akita University)

Chair of the Treasury Committee

Yohta Kumaki (Senshu University)

Vice-Chair of the Treasury Committee

Yasuhiro Ochiai (Nihon University)

Chair of the Program Scheduling

Jun Sato (Geospatial Information Authority of Japan)

Vice-Chair of the Program Scheduling

Hideyuki Fujita (The University of Electro-Communications)

Chair of the Public Relations Committee

Kaori Ito (Tokyo University of Science)

Chair of the Venue & Exhibitions
Atsushi Suzuki (Rissho University)

Chair of the Events & Excursions –

Hiroshi Ota (Keio Futsubu School)

Chair of the Commission Meeting –

Mamoru Koarai (Ibaraki University)

Member -

Yasushi Asami (The University of Tokyo)
Teruko Usui (Nara University)
Kohei Okamoto (Nagoya University)

Ryosuke Shibasaki (The University of Tokyo)

Yukio Himiyama (Hokkaido University of Education)

Keiji Yano (Ritsumeikan University)

Toru Ishikawa (The University of Tokyo)
Atsuyuki Okabe (Aoyama Gakuin University)
Takashi Oguchi (The University of Tokyo)
Shigeko Haruyama (Mie University)
Yuji Murayama (Tsukuba University)

Sponsor List (in alphabetival order)

GLOBAL



HEMISPHERE



CONTINENTAL









INTERNATIONAL TECHNICAL-COMMERCIAL EXHIBITION

- AERO ASAHI CORPORATION
- ASAHI ETIC CO., LTD.
- Center for Spatial Information Science,
 the University of Tokyo & Tokyo Digital Archives Project
- CHINA MAP CULTURAL AND CREATIVE INDUSTRY ALLIANCE
- EAST VIEW GEOSPATIAL
- Esri
- Esri Japan Corporation
- Hokkaido-Chizu Co., Ltd.
- KIMOTO CO., LTD.

- Laboratory for Cartographic Literacy
- Ministory of Internal Affairs and Communication
- ORBITAL NET INC.
- Pacific Spatial Solutions, Inc. / Avenza Systems Inc.
- PASCO CORPORATION
- Remote Sensing Technology Center of Japan
- SuperMap Japan CO., Ltd.
- TEIKOKU SHOIN
- The Korean Cartographic Association
- TOKYO GEOGRAPHICAL SOCIETY

ADVERTISEMENT IN CONFERENCE PRODUCTS

- Georepublic Japan
- MIERUNE Inc.

- Nippon Sogo Systems, Inc.
- Taylor & Francis Asia Pacific

SUPPORTED BY

- The Association of Japanese Geographers
- GIS Association of Japan
- Geospatial Information Authority of Japan
- The Human Geographical Society of Japan
- Japan Aerospace Exploration Agency

- Japan Cartographers Association
- Japan Coast Guard
- Japan Organization of Geographical Sciences
- Tokyo Geographical Society
- Tokyo Metropolitan Government

Conference Themes

Venne Miraikan Plaza Heisei Integrated/Cancelled

ICC • 2 0 1 9

- T01 Art and Cartography
- T02 Atlases
- T03 Cartographic Heritage into the Digital
- T04 Cartography and Children
- T05 Cartography in Early Warning and Crisis Management
- T06 Cognitive Issues in Geographic Information Visualization
- **T07** Education and Training
- Tos Generalisation and Multiple Representation
- T09 Geospatial Analysis and Modeling
- [110] GI for Sustainability
- History of Cartography
- T12 Location Based Services
- T13 Map Design
- 114 Map Production and Geoinformation Management
- T15 Map Projections
- III6 Maps and Graphics for Blind and Partially Sighted People
- T17 Maps and the Internet
- T18 Mountain Cartography
- 119 Open Source Geospatial Technologies
- T20 Planetary Cartography
- T21 SDI and Standards
- T22 Sensor-driven Mapping
- T23 Topographic Mapping
- T24 Toponymy
- T25 Ubiquitous Mapping, Spatial DB and IoT-Based Systems
- T26 Use, User and Usability Issues
- T27 Visual Analytics
- T28 Marine Cartography
- T29 Digital Humanities and GIS
- GIS, Remote Sensing and Cartographic Theory, Methodology and Applications
- 131 Visualization and Analysis of Geographical Process
- T32 Mapping Cities
- 133 Design and visual variables: Rethinking Jacques Bertin
- T34 Geo for All: Open source GIS education
- T35 Crowdsourced Geospatial Information
- Tansition to Modern and Contemporary Mappings
- T37 Maps for SDGs
- T38 Mapping the Environment
- T39 Theoretical Cartography
- 140 AI, Robotics, Autonomous Cars and Mapping
- T41 Maps and Games
- 142 Big Data and Data Science
- T43 Others
- Asia Asia GIS

Keynote Presentations



Venkatesh Raghavan

Professor of Geoinformatics, Osaka City University, Japan

- TUE 16 JUL
- **13:30-14:30**
- International Conference Hall, Plaza Heisei

BIOGRAPHY

Prof. Venkatesh Raghavan is an alumnus of the Department of Geology, Pune University and obtained his Doctor of Science in Geological Remote Sensing from Osaka City University Japan in 1994. He is presently based in Japan as Professor of Geoinformatics at the Graduate School of Engineering, Osaka City University. His research interest includes geospatial Web Services, sensor network, Geo-Crowd Sourcing and remote sensing for change detection. Prof. Venkatesh Raghavan was one of the founders of the Free and Open Source Software for Geoinformatics (FOSS4G) global initiative in 2004. He has been involved in OSGeo Foundation (www.osgeo.org) since its inception in 2006. He was on the first OSGeo Board and was re-elected to again in 2015 and served as the President of the Foundation during 2016-2017. He is on the Advisory Board of the Geo4All initiative (www.geo4all.org). He plays active role in promoting FOSS4G in Asia.

Prof. Raghavan is currently Co-Editor-in-Chief of Spatial Information Research and is on the Editorial Board of International Journal of Geoinformatics and Applied Geomatics journals. He is the founder of ZOO WPS Platform Project which offers a comprehensive framework for deploying Geospatial-Software as a Service (Geo-SaaS). He is a team leader and member in several Geoinformatics projects and has vast experience in conducting national and international training programs and development of learning materials for RS/GIS using FOSS4G. He is actively involved in promoting Free and Open Source Software Solutions for Geoinformatics (FOSS4G) worldwide including organizing global, regional and national FOSS4G events.

He was awarded the Mining & Material Processing Institute of Japan Young Scientist Award in 1995. He has taken up visiting professor assignments at prestigious universities such as the Asian Institute of Technology, Bangkok and China University of Mining and Technology, Beijing. Prof. Venkatesh Raghavan was recipient of the 2012 Sol Katz Award for his contribution to the Open Geospatial Community and remains to be only Asian to receive this honour till date.

Beyond the Jargon: FOSS4G, OSGeo, Geo4All and ME4E

Geo-enabled Information and Communication Technology (Geo-ICT) is the mainstay of several international and national initiatives. Geo-ICT research contributes to the development of various location-aware services using Global Positioning Systems (GPS), the Internet of Things (IoT), Sensor Networks (weather, environment, water/air pollution etc), and Remote Sensing (satellites, UAV's). Applied Geoinformatics, using tools such as Geographic Information System (GIS) and Remote Sensing, supports an increasingly wide range of disciplines that include the arts, humanities, social/natural sciences and engineering.

Open Source Software, Open Hardware, Open Data and Open Standards constitute the four vital pillars supporting the implementation and deployment of interoperable and scalable Geo-ICT solutions for a variety of applications areas. A robust and customizable platform to facilitate Geospatial-Software as a Service (Geo-SaaS) forms the backbone of several citizen centric initiatives. Prudent and effective use of geospatial technologies requires the fostering of a highly skilled workforce for developing, maintaining Geo-ICT solutions for societal needsThe FOSS4G (Free and Open Source Solutions for Geoinformatics) initiative that began in 2004, has gained widespread acceptance the world over the 15 years. Since 2006, the Open Source Geospatial Foundation (OSGeo) has been spearheading the collaborative development of open source geospatial software and promote its widespread use. Active OSGeo Chapters have also been established worldwide to cater to specific local needs. As a part of the educational outreach and skill development, the OSGeo Foundation along with partner organizations such as the International Cartographic Association and the International Society for Photogrammetry and Remote Sensing has also established the Geo4All international network of universities and research institutions offering highlevel training and sharing of knowledge and experiences to build a strong and vibrant geospatial workforce.

Further, in recent years, a wealth of geospatial Open Data has become available through international and national agencies but also through participatory data production initiatives such as the Open Street Map. Due to the proliferation of GPS-enabled devices, Crowd Sourcing and Volunteered Geographic Information has also facilitated easy gathering and value addition of open geospatial data. The past decade has also seen the maturity of international standards for geospatial data exchanges and interoperability though the initiatives of the Open Geospatial Consortium (OGC) and ISO.

This talk aims at demystifying the acronyms FOSS4G, OSGeo and Geo4all through temporal focus on the past, present and future. The speaker plans to narrate some anecdotes and personal experiences as experiential traveller the FOSS4G world. A gist of some new initiatives being undertaken and priorities for coming years will be outlined. Lastly, opportunities for joint industry-academia-government initiatives for collaborative innovation in mapping and cartography will be discussed. Some examples of leveraging the Free & Open geospatial ecosystem for deploying a participatory mapping framework to bring about positive social change will also be presented.



Steve Coast

Vice president, TomTom

- WED 17 JUL
- **13:30-14:30**
- International Conference Hall, Plaza Heisei

BIOGRAPHY

Coast interned at Wolfram Research before studying computing science at University College London (UCL)

In July 2004, he founded the OpenStreetMap project (OSM).

Coast set up Z.X.V. Ltd. with Nick Black, Tom Carden and Ben Gimpert as a technology consultancy in 2005. In 2008 this became CloudMade after investment by Nikolaj Nyholm and Sunstone Capital (company's website claims it was established in 2007). He resigned from CloudMade in October 2010, although he remained a shareholder.[citation needed]

On 23 November 2010, Coast announced that he had accepted a position as Principal Architect at Microsoft's Bing Mobile

On 3 September 2013, Coast wrote on his blog that he had started to work for TeleNav, taking care of OSM development for the company's Scout navigator.

In March 2014, Coast became an advisor to Auth0, an identity-as-a-service provider.

In November 2015, Coast published "The Book of OSM". The book contains 15 interviews conducted by Coast with various users who had participated in the project since its beginning.

In January 2016, he stepped down from full-time work at TeleNav and started his work as a board advisor in Navmii. In March 2016 he started working as Chief Evangelist for what3words. In May 2016 he became an advisor in MapJam. In fall 2017, he joined DigitalGlobe. In spring 2019 he joined TomTom as a vice president in the Maps department.

The Past, Present, and Future of OpenStreetMap

Steve will be presenting on the past, present and future of OpenStreetMap – discussing how to edit, licensing, community and more. Steve will also discuss his book, "The Book of OSM", containing interviews with 15 early adopters of OSM to capture the early growth and feeling of the project.

ICC - 2 0 1 9

Keynote Presentations

Ayako Kagawa

Geographic Information Officer, Chief Cartographic Unit, Geospatial Information Section, Office of Information and Communications Technology, United Nations

- THU 18 JUL
- **13:30-14:30**
- International Conference Hall, Plaza Heisei

BIOGRAPHY

The United Nations Geospatial Information Section is an office responsible in providing strategic and tactical geospatial information management services to the United Nations Secretariat. The Section provides wide range of services including maps and guidance for UN official publications and customised geospatial services for the Secretariat; serves as the Secretariat function of the United Nations Committee of Experts on Global Geospatial Information Management (UN-GGIM); provides technical support on international boundary issues including administrative boundaries; and provides programme management support to United Nations field missions who have geospatial support components. The Section provides technology driven solutions to enable Secretariat colleagues who are entrusted by the international community to resolve challenging global mandates and missions.

Ayako Kagawa is a Chartered Geographer, serving the United Nations since 2003 in various capacity including thematic mapping for the United Nations Office on Drugs and Crime (UNODC), topographic mapping for the peacekeepers in the United Nations Disengagement Observation Force (UNDOF) and currently with the United Nations Geospatial Information Section. She provides policy guidance and operational support in the areas of cartography, geospatial information management, international boundaries and geographical names. Prior to the United Nations, Ayako has worked with Japan Map Center as a Planning Officer in Japan and as a research assistant and a lecturer in ITC (Faculty of Geo-Information Science and Earth Observation, University of Twente) in The Netherlands.

The Role of Cartographers in a Sustainable Development World

The 2030 Agenda for Sustainable Development or also known as the Sustainable Development Goals (SDGs) is the new global paradigm and blueprint to achieve a better and more sustainable future for all. To collectively achieve the SDGs, the global community agreed on 17 Goals as a baseline framework to measure and monitor its growth. How to measure and monitor development progress by countries has been a long-standing debate since the era of Millennium Development Goals (MDGs) in the 2000s but with the establishment of Inter-Agency and Expert Group on SDG Indicators (IAEG-SDGs), the SDGs have a clearer framework on how to monitor progress and the global community are grappling on how to effectively collect, analyse, visualise and report their successes.

Within the United Nations, there is an attempt in providing principles and tools on how best to report the SDGs at country and local level as its success lies in the ownership and accountability at all levels. The Secretary-General of the United Nations has been anxious on how the use of technologies can accelerate the SDGs and to facilitate the alignments with the values enshrined in the United Nations Charter, the Universal Declaration of Human Rights, and the norms and standards of International Laws.

In this paradigm, what should be the role of cartographers and geospatial information management experts to ensure how maps and geospatial information can be effectively used by the global community at all levels to communicate their challenges and successes from planning to implementing, monitoring, analysing, visualising and reporting on sustainable development? This presentation argues the importance of listening the challenges, asking questions to the policy makers, sharing best practices and building a consensus on the issues surrounding the SDGs before demonstrating the diverse cartographic skills available to communicate the intended message better. Hence, the importance of context has never changed and provides the cartographic and geospatial information management community an opportunity to demonstrate the potential and a vision of maps for sustainable for all through better communication.

*The views expressed are those of the author(s) and do not necessarily reflect those of the United Nations



Eric Gundersen

Mapbox CEO

- FRI 19 JUL
- **13:30-14:30**
- International Conference Hall, Plaza Heisei

BIOGRAPHY

As CEO of Mapbox, Eric Gundersen oversees product, business, and marketing.

Eric started Mapbox to create tools that make location data powerful and available to everyone. Previously, Eric co-founded Development Seed, a consultancy that developed open source tools for international development agencies and nonprofits to map the world.

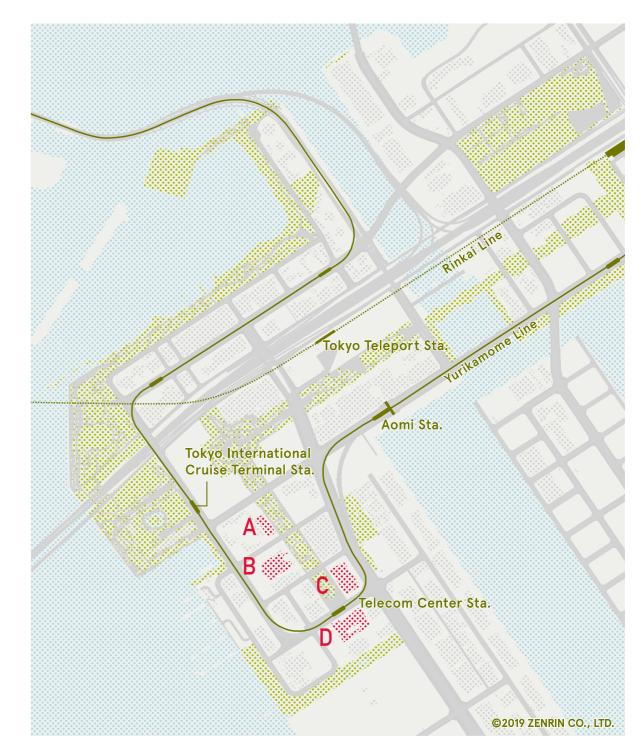
He holds a master's degree in International Development, and a dual bachelor's degree in Economics and International Relations from American University.

Building a living map of the world updated from billions of sensors

Mapbox maps learn from every application they're embedded in. Over 640 million people use Mapbox every month. Every day these devices generate 14 billion anonymous sensor readings that are used to deliver precise traffic data and instantly ship over 100,000 daily changes to maps on any connected device. Using Al and machine learning, this information delivers precise, predictive drive times and finds the best routes for drivers.

Eric Gundersen, CEO and Founder of Mapbox, will speak about the future of mapping, from its roots with OpenStreetMap to sharing new plans on launching in Japan with SoftBank this summer. Gundersen will also do a live demo of this new AR Vision, turning cameras into co-pilots using Al-powered semantic segmentation, object detection, and classification to identify the variables that define a driver's journey. This live data with distributed sensors can detect construction, recognize street signs and speed limits, and identify potential hazards to enable augmented reality navigation and automated driving.

Venue



A...Tokyo International Exchange Center (Plaza Heisei)

B...National Museum of Emerging Science and Innovation (Miraikan)

C...Tokyo Metropolitan Industrial Technology Research Center

D...Telecom Center

ICC • 2 0 1 9

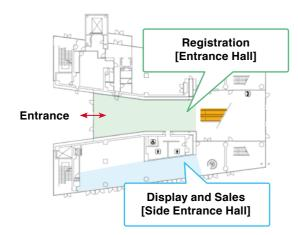
Floor Plan

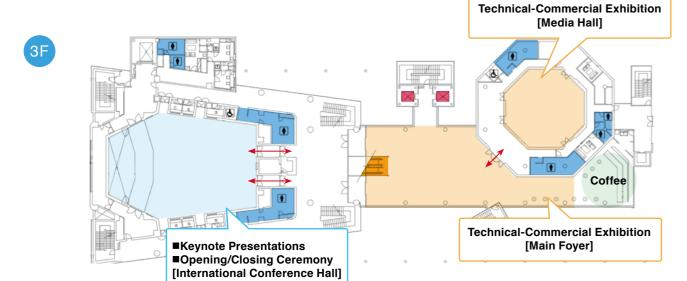


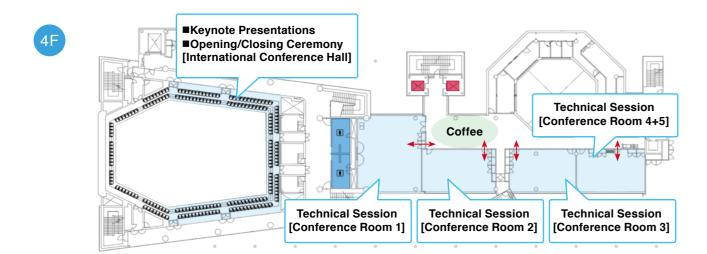
ICC - 2 0 1 9

Plaza Heisei







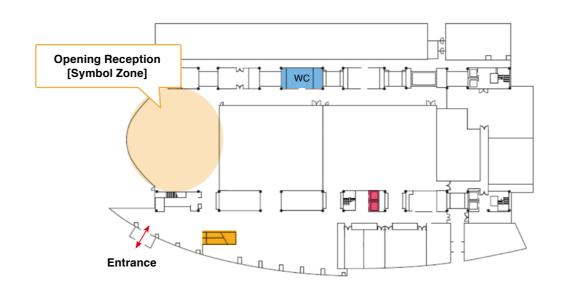


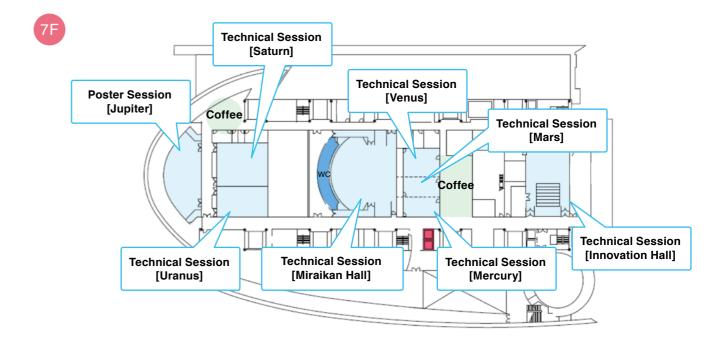
Floor Plan



Miraikan - National Museum of Emerging Science and Innovation







ICC • 2 0 1 9

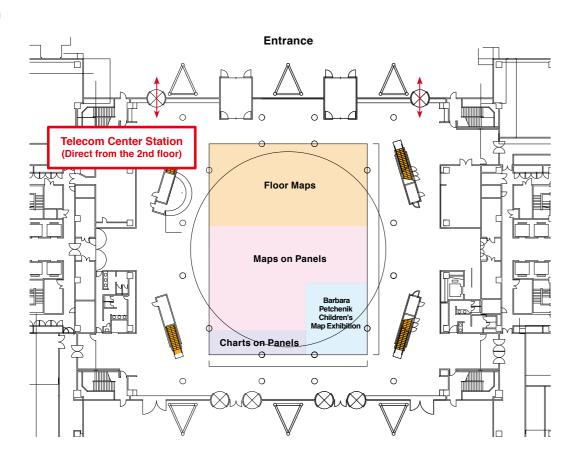
Floor Plan



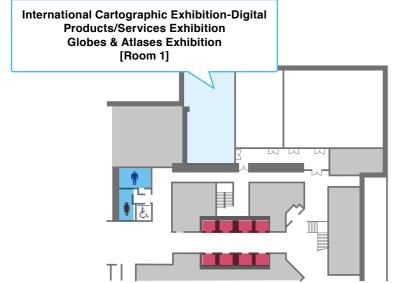
ICC - 2 0 1 9

TELECOM CENTER BUILDING









10

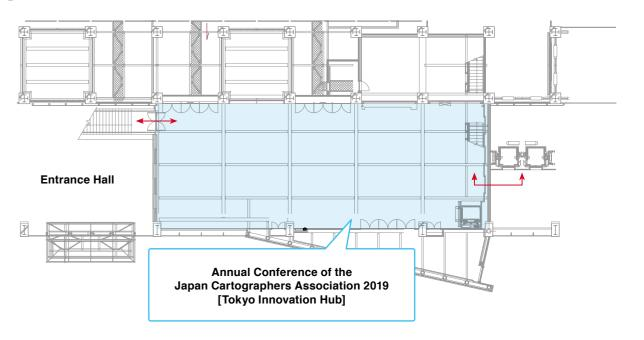
- ·Atlases
- · Digital Products
- · Digital Services
- · Educational Cartographic Products
- · Other Cartographic Products

Floor Plan

TOKYO METROPOLITAN INDUSTROAL TECHNOLOGY RESEARCH INSTITUTE

*Registration desk will be on the 1st floor





ICC2019 Joint Activities

Annual Conference of the Japan Cartographers Association 2019 -

16th Jul. 10:00 - 18:00

Presentations (oral, poster sessions), Workshop on "MIURA-ORI", Japanese Cartographic Exhibition

17th Jul. 10:00 - 13:30

Special Session on "Technical Terms for Digital Mapping", Presidential Address, Japanese Cartographic Exhibition # ICC2019 participants are allowed to join the meeting (All presentations are held in Japanese)

Special Exhibition "Japanese Maps: Past, present and future" -

Supported by the Future Map Consortium

18th and 19th Jul. 10:00 - 17:00

A variety of Japanese maps and tools for mapping, including a navigation system with the quasi-zenith satellite, an application for browsing old maps with smartphone, and aerial views of Tokyo.

11

Everyone can freely visit and enjoy the exhibition.

ICC - 2 0 1 9

International Cartographic Exhibition

The official opening of the International Cartographic Exhibition will take place in Telecom Center Building on Tuesday the 16th July at 9:00.

During the cartographic exhibition countries from all over the world will exhibit most recent cartographic products in digital or paper format. Maps and cartographic products are submitted in 7 different categories:

- Maps on panels
- Charts on panels
- Atlases
- Digital Products
- Digital Services
- Educational Cartographic Products
- Other Cartographic Products

Barbara Petchenik Children's World Map Drawing Competition

The competition was created by the International Cartographic Association in 1993 as a memorial for Barbara Petchenik, a past Vice president of the ICA and cartographer who had a lifelong interest in maps for children. The aim of the contest is to promote the creative representation of the world in graphic form by children.

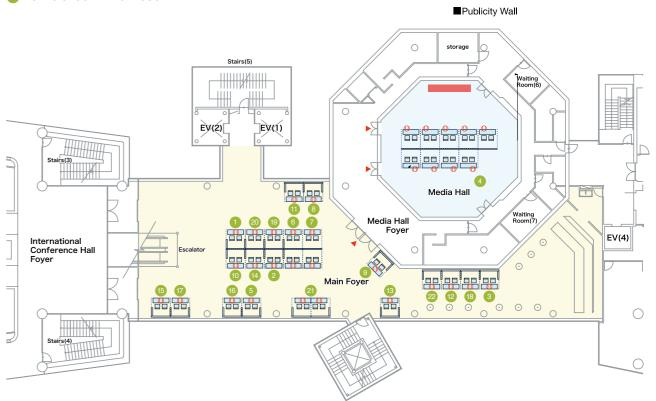
188 drawings by national winners from 33 countries are exhibited in Telecom Center Building from 16th to 19th July.

International Technical-Commercial Exhibition

Local Organizing Committee of ICC2019 holds the Technical Exhibition sponsored by the following exhibitors in Tokyo International Exchange Center (Plaza Heisei) from 16th to 19th July.

*In alphabetical order

- **1** AERO ASAHI CORPORATION
- 2 ASAHI ETIC CO., LTD.
- 3 Center for Spatial Information Science, the University of Tokyo & UTokyo Digital Archives Project
- 4 CHINA MAP CULTURAL AND CREATIVE INDUSTRY ALLIANCE
- 5 EAST VIEW GEOSPATIAL
- 6 Esri
- Esri Japan Corporation
- 8 Hokkaido-Chizu Co., Ltd.
- 9 ICC2021 Florence, ITALY
- 10 Japan Map Center
- 11 KIMOTO CO., LTD.
- 12 Laboratory for Cartographic Literacy
- Mapping Technology Association
- Ministry of Internal Affairs and Communication
- **15** ORBITAL NET INC.
- 16 Pacific Spatial Solutions, Inc. / Avenza Systems Inc.
- **177** PASCO CORPORATION
- 18 Remote Sensing Technology Center of Japan
- SuperMap Japan CO., Ltd.
- 20 TEIKOKU SHOIN
- 21 NGII with KCA
- 22 TOKYO GEOGRAPHICAL SOCIETY



Technical Tour

T-Course A

GSI (Geospatial Information Authority of Japan) and JAXA (The **Japan Aerospace Exploration Agency)**

19th of July, 9 am - 6 pm



ICC - 2 0 1 9

T-Course B

19th Century Early Modern Maps by Japanese map maker Nagakubo Sekisui at Koga-city: The National Diet Library and **Koga Historical Museum**

17th of July, 8 am - 6 pm



T-Course C

Marine Cartography Site at Tokyo Bay, supported by JHOD (The Hydrographic and Oceanographic Department, **Japan Coast Guard)**

16th or 18th of July, 1 pm - 4 pm



T-Course D

The Hydrographic and Oceanographic Museum of JHOD (The Hydrographic and Oceanographic Museum, Japan Coast Guard)

16th or 18th of July, 2 pm - 3 pm



T-Course E

National Diet Library (NDL)

17th of July, 2 pm - 4 pm



Roppongi Hills Mori Tower and Diorama Model of **Downtown Tokyo**

16th of July, 2 pm - 5 pm



T-Course G

Tokyo "Suribachi" Topography Tour and "Cartographic Night" at Shibuya town

17th of July







Tokyo Landscape "The Canal and Rivers create the Tokyo", discovery cruise by ship that special experience of Japanese Megalopolis History (Edo to Tokyo)

Departure at 3 pm and dissolution at 7 pm on 16th July



T-Course I

High-School in Tokyo and **Cartographic Education Class**

19th of July, 1 pm - 4 pm







Social Program

Opening Ceremony

Date:Monday, 15 July 6pm-8:40pm

Venue: Plaza Heisei International Conference Hall

Opening Reception

Date: Tuesday, 16 July 6:30pm

Venue: National Museum of Emerging Science and Innovation (Miraikan), "Symbol Zone"

Enjoy the Opening Reception right under the "The Geo-Cosmos", the symbol exhibit of Miraikan.

This symbol produces a rendition of our Earth shining brightly in space with a super high precision exceeding 10 million pixels. It is the world's first "Globe-like display" using organic LED panels.

Gala Dinner

Date: Friday, 19 July 7pm-9pm

Venue: Happo-en

URL: http://happo-en.com/banquet/

Enjoy the Gala Dinner which will take place in Happo-en restaurant. Happo-en is grounded in all aspects of Japanese culture - traditional gardens, architecture, culinary techniques, art, music and many others - introducing the world of Japanese beauty and culture.

Young Cartographers Social Gathering

Date: Wednesday, 17 July 6:30pm

Venue: National Museum of Emerging Science and Innovation(Miraikan)

* The details will be announced on the ICC2019 Website.

Orienteering

Date: Friday, 19 July 7am-9am

Event center: Open space under the big bridge of KIBA Park

Japanese Culture and Sightseeing Tour

Japanese Culture and Sightseeing Tour (Supported by Tokyo Metropolitan Government)

afternoon 16th, 18th of July

CS- Tour B

Mt. Fuji and Mt. Hakone, Scienic and Geoscience Volcanos tour

15th of July 8 am - 7 pm











CS- Tour C

Heartful Japan "Town of Chichibu" and visit 20th of July, 9 am - 9 pm








ICC • 2 0 1 9

Post Congress Tour

PC-Tour A

Hiroshima Peace GIS and "Setouchi Inland Sea" Tour, plus Kyoto "Gion Festival"

5 nights and 6 days 20th to 25th of July, 2019











PC-Tour B

18th Century, old Okinawa "Ryukyu" dynasty's map explore, plus Kyoto "Gion Festival"

4 nights and 5 days 21th to 25th of July, 2019













PC-Tour C

Old Capitals, "Nara" and "Kyoto" Map Explore tour, plus Kyoto "Gion Festival"

2 nights and 3days 22nd to 24th of July,







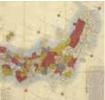


PC-Tour D

Heartful Country, Town of Takahagi and 19th Century Modern Japanese map maker "Nagakubo Sekisui's Home town"

1 nights and 2 days 21th to 22nd of July, 2019







Program at a Glance

	MON 15 JUL	TUE 16 JUL	WED 17 JUL	THU 18 JUL	FRI 19 JUL	SAT 20 JUL
	Commission & Workshops	Technical Sessions	Technical Sessions	Technical Sessions	Technical Sessions	General Assembly (2)
АМ		Scientific Posters	Scientific Posters	Scientific Posters	Scientific Posters	
		Exhibition	Exhibition	Exhibition	Exhibition	
PM ·	General Assembly (1)	Keynote (1)	Keynote (2)	Keynote (3)	Keynote (4)	Closing Ceremony
	Commission & Workshops	Technical Sessions	Technical Sessions	Technical Sessions	Technical Sessions	
		Scientific Posters	Scientific Posters	Scientific Posters	Scientific Posters	
		Exhibition	Exhibition	Exhibition	Exhibition	
Evening	Opening Ceremony	Opening Reception	Young Cartographers Social Gathering		Gala Dinner	

Miraikan - National Museum of Emerging Science and Innovation

Plaza Heisei

Telecom Center Building

Tokyo Metropolitan Industroal Technology Research Institute

Miraikan Plaza Heisei

Scientific Program at a Glance

	MON 15 JUL		TUE 16 JUL			WED 17 JUL	
0.00 40.00		Session		Poster	Session		Poster
8:30-10:20 (Miraikan)				Session			Session
9:20-10:20 (Plaza Heisei)		T01-1	Saturn	P-1	T01-5	Saturn	P-2 Jupiter
(Flaza Fleisei)		T02-1	Innovation Hall	Jupiter	T02-5	Innovation Hall	Jupiter
		T12-1	Uranus		T07-1	Venus	
		T25-1	Mars		T09-3	Miraikan Hall	
		Asia-1	Conference room 4+5		T13-1	Uranus	
		T36-1	Conference room 1		T18-1	Mars	
					T19-1	Mercury	
					Asia-5	Conference room 4+5	
					T26-1	Conference room 2	
					T42-1	Conference room 3	
				10:20-10:50	Coffee Break		
10:50-12:10		Session			Session		
		T01-2	Saturn		T02-6	Innovation Hall	
		T02-2	Innovation Hall		T07-2	Venus	
		T04-1	Mars		T09-4	Miraikan Hall	
		T05-1	Venus		T13-2	Uranus	
		T12-2	Uranus		T18-2	Mars	
		T24-1	Mercury		T30-1	Saturn	
		Asia-2	Conference room 4+5		T31-1	Mercury	
		T06-1	Conference room 2		Asia-6	Conference room 4+5	
		T32b-1	Conference room 3		T26-2	Conference room 2	
			Conference room 1				
		T36-2	Conference room 1		T34/35-3	Conference room 1	
		-			T42-2	Conference room 3	
10.00 11.00	13:00-17:00	_		12:10-13:3	0 Lunch		
13:30-14:30	General		Keynote 1			Keynote 2	
	Assembly			14:30-14:5	60 Break		
14:50-16:10	Miraikan Hall	Session			Session		
		T01-3	Saturn		T07-3	Venus	
		T02-3	Innovation Hall		T09-5	Miraikan Hall	
		T04-2	Mars		T13-3	Uranus	
		T05-2	Venus		T23-1	Mars	
		T09-1	Miraikan Hall		T30-2	Saturn	
		T12-3	Uranus		T31-2	Mercury	
		T24-2	Mercury		T39-1	Innovation Hall	
		Asia-3	Conference room 4+5		Asia-7	Conference room 4+5	
		T06-2	Conference room 2		T06-4	Conference room 2	
		T32b-2	Conference room 3		T34/35-4	Conference room 1	
		T34/35-1	Conference room 1		T42-3	Conference room 3	
				16:10-16:40	Coffee Break		
16:40-18:00		Session			Session		
		T01-4	Saturn		T07-4	Venus	
		T02-4	Innovation Hall		T09-6	Miraikan Hall	
		T04-3	Mars		T13-4	Uranus	
		T05-3	Venus		T23-2	Mars	
		T09-2	Miraikan Hall		T30-3	Saturn	
		T12-4	Uranus		T31-3	Mercury	
		T24-3	Mercury		T39-2	Innovation Hall	
		Asia-4	Conference room 4+5		T06-5	Conference room 2	
		T06-3	Conference room 2		T34/35-5	Conference room 1	
		T32b-3	Conference room 3		T42-4	Conference room 3	
		T34/35-2	Conference room 1		132-4	Joinerence (Join 3	
18:00-		.0-700-2	Conference rount I				
	18:00-20:00 Opening Ceremony International Conference Hall	18:30-21:00 Opening Reception Symbol Zone					

		THU 18 JUL			FRI 19JUL		SAT 20 JU
10:20 ikan)	Session		Poster Session	Session		Poster Session	
10:20	T03-1	Mars	P-3	T08-1	Uranus	P-4	
a Heisei)	T07-5	Venus	Jupiter	T09-11	Miraikan Hall	Jupiter	9:00-12:00
	T09-7	Miraikan Hall		T10-1	Mars		General Assembly
	T13-5	Uranus		T11-3	Saturn		Internation
	T21-1	Saturn		T38-1	Conference room 4+5		Conference Hall
	T31-4	Mercury		T40-1	Conference room 1		
	T17-1	Conference room 1		T43-1	Conference room 3		
	T29-1	Conference room 4+5					
			10:20-10:5	0 Coffee Break			
-12:10		SS1			SS2		
	Session			Session			
	T03-2	Mars		T08-2	Uranus		
	T07-6	Venus		T09-12	Miraikan Hall		
	T09-8	Miraikan Hall		T11-4	Saturn		
	T13-6	Uranus		T30-7	Innovation Hall		
	T21-2	Saturn		T27-1	Conference room 2		
	T30-4	Innovation Hall		T38-2	Conference room 4+5		
	T31-5	Mercury		T40-2	Conference room 1		
	T17-2	Conference room 1		T43-2	Conference room 3		
	T26-3	Conference room 2					
	T33-1	Conference room 3					
44.00			12:10-	13:30 Lunch			13:00-15:30
-14:30		Keynote 3			Keynote 4		Closing
-16:10	0		14:30-	14:50 Break			Ceremony Internation
-10.10	Session T03-3	Mars		Session T08-3	Uranus		Conference Hall
	T09-9	Miraikan Hall		T09-13	Miraikan Hall		riali
	T11-1	Saturn		T11-5	Saturn		
	T16-1	Mercury		T14-1	Mercury		
	T28-1	Venus		T15-1	Mars		
	T30-5	Innovation Hall		T30-8	Innovation Hall		
	T41-1	Uranus		T32a-1	Venus		
	T17-3	Conference room 1		T27-2	Conference room 2		
	T26-4	Conference room 2		T37-1	Conference room 1		
	T29-2	Conference room 4+5		T38-3	Conference room 4+5		
	T33-2	Conference room 3		T43-3	Conference room 3		
			16:10-16:4	Coffee Break			
-18:00	Session			Session			
	T03-4	Mars		T08-4	Uranus		
	T09-10	Miraikan Hall		T11-6	Saturn		
	T11-2	Saturn		T14-2	Mercury		
	T16-2	Mercury		T15-2	Mars		
	T30-6	Innovation Hall		T30-9	Innovation Hall		
	T41-2	Uranus		T32a-2	Venus		
	T17-4	Conference room 1		T27-3	Conference room 2		
	T26-5	Conference room 2		T37-2	Conference room 1		
	T29-3	Conference room 4+5		T43-4	Conference room 3		
	T33-3	Conference room 3					
				19:00-22:00			
				Gala Dinner Happo-en			
				парро-еп			

Miraikan
Plaza Heisei
*name...presenter

8:30-10:20		Art, History & Design Saturn (Miraikan) haron Hayashi (York University)
	T01-1-1	Procedural Knowledge of Graphic Design for Analysing Graphic Elements in Historical Urban Maps Chenyang Xie
	T01-1-2	Who were cartographers of manuscript topographic maps in the Enlightenment? Beata Medyńska-Gulij
	T01-1-3	3D art cartography in Belarus: The historical development and achievements in the modern period Anna German
	T01-1-4	City maps: Dreams, Art, Cartography, Planning Cosimo Palagiano
8:30-10:20		Atlases - Theory and Principles Innovation Hall (Miraikan) rancis Harvey (Leibniz-Institute for Regional Geography)
	T02-1-1	National atlases - an atlas type reconsidered Eric H Losang
	T02-1-2	Atlases and Systems Theory within Systematic Cartography Vit Vozenilek
	T02-1-3	3D Carto-Graphics – Principles, Methods and Examples for Interactive Atlases René Sieber, Remo Eichenberger, Lorenz Hurni
8:30-10:20		Location Based Services I
		Incorporating directional signs into indoor navigation systems Wangshu Wang, Haosheng Huang, Hao Lyu, Georg Gartner
	T12-1-2	The development of a cognitive indoor route planning algorithm: which aspects to include? Nina Vanhaeren, Kristien Ooms, Philippe De Maeyer
	T12-1-3	Linking perception to decision point complexity for adaptive indoor wayfinding support Laure De Cock, Kristien Ooms, Nico Van De Weghe, Philippe De Maeyer
	T12-1-4	Positioning Locality Based on Cognitive Directions and Context in Indoor Landmark Reference System Yankun Wang, Weixi Wang, Xiaoming Li, Shengjun Tang, You Li
8:30-10:20	T25-1	Ubiquitous Mapping Mars (Miraikan)
	Chair: M	lasatoshi Arikawa (Akita University)
	T25-1-1	Intergenerational differences in the use of maps: results from an online survey Yoshiki Wakabayashi
	T25-1-2	Library
	T25-1-3	Akinori Takahashi, Shinpei Ito, Masatoshi Arikawa, Ruochen Si
		Masatoshi Arikawa, <u>Hoshito Tokita</u> , Ruochen Si, Ren Sato, Ryodai Tayama, Akinori Takahashi
9:20-10:20	Chair: Y	Opening Remarks and First Asia GIS Keynote ··· Conference Room 4+5 (Plaza Heisei) ohta Kumaki (Senshu University)
	Asia-1-1	Brief opening remarks Anond Snidvongs (GISTDA)
	Asia-1-2	30 Years Development of Geographic Information Systems <u>Deren Li</u> (Wuhan University)
9:20-10:20		The transition to contemporary mappings ······ Conference Room 1 (Plaza Heisei) fam Wing Fung (The University of Hong Kong)
	T36-1-1	The gradual reinforcement of Japanese mapping in pre-colonial Taiwan and Korea Shigeru Kobayashi
	T36-1-2	
	T36-1-3	

Tuesday,	July 16
----------	---------



10:50-12:10	Asia-2 Mapping and GIS in Asia I Conference Room 4+5 (Plaza Heisei)
	Chair: Jianya GONG (Wuhan University)
	Asia-2-1 Assessing airport ground access by public transit in Chinese city-regions Xingjian Liu
	Asia-2-2 Mapping Geo-spatial Dimensions of Water in Jammu and Kashmir to Pursue Wider Peace Seema Mehra, Premendra Kumar Parihar
	Asia-2-3 Classifying and Mapping Street-Blocks Based on Multi-Source Spatio-Temporal Data Jiansi Yang, Shuai Liu, Mingsheng Liao, Yandong Wang
	Asia-2-4 Delineation of Chinese county-scale urban function patterns with the real-time Tencent user
	density <u>Yao Yao,</u> Jianfeng Zhou, Qingfeng Guan, Yaqian Zhai
10:50-12:10	T01-2 Journey as Method Saturn (Miraikan)
	Chair: Cristina M. Iosifescu Enescu (ETH Zurich, Switzerland)
	T01-2-1 "A journey as a flow": A personal spatio-temporal projection of the world. Aleksandra Stanczak, Antoni Moore
	T01-2-2 Drawing North America by Hand Anton Thomas
	T01-2-3 Maps of Literary Trails in Thessaloniki Alexandra Koussoulakou, Yiannis Mitzias, Konstantinos Ntovas, Symeon Simeonidis, Michail Bakoyannis
	T01-2-4 Borderknots – cartographying experiences of crossing borders Katrin Gattinger
10:50-12:10	T02-2 Atlases – Processes and Tools ······Innovation Hall (Miraikan) Chair: Eric Losang (Leibniz-Institute for Regional Geography)
	T02-2-1 The automation of processes of atlas mapping Sergey Anatolyevich Krylov, Gleb Igorevich Zagrebin, Anton Viktorovich Dvornikov, Dmitriy Sergeyevich Loginov, Ivan Evgenyevich Fokin
	T02-2-2 Graphical modeling with the chorematic method. A case study on Saudi Arabia. Mohsen Dhieb
	T02-2-3 Extending Exploration and Navigation Capabilities of the Atlas of Switzerland Michael Schmuki, René Sieber, Lorenz Hurni
	T02-2-4 Maps under the global condition: a new tool to study the evolution of cartographic language Pierre Cherrier, Sebastian Lentz, Jana Moser, Laura Pflug
10:50-12:10	T04-1 Cartography and Children 1
	T04-1-1 Teaching basic map concepts in three countries: Azerbaijan, Hungary and United Arab Emirates José Jesús Reyes Nunez, Naeema Al Hosani, Nargiz Safaraliyeva
	T04-1-2 Spatial Thinking in Children's Education: The relationship between Geography and Cartography Paula Strina Juliasz, Sonia Vanzella Castellar
	T04-1-3 Initiative aiming to introduce children to maps in Kenya Catherine Mugure Njore, Bartholomew Kuria Thiong'O, Charles Mwangi Kimari
	T04-1-4 School Atlas with Augmented Reality Nikola Petrov Yonov
10:50-12:10	T05-1 Cartography in Early Warning and Crisis Management 1 ····· Venus (Miraikan)
	Chair: Jiping Liu (Chinese Academy of Surveying and Mapping)
	T05-1-1 Using GIS and cartography as part of the whole-of-society approach to determine coercion into marine wildlife poaching and piracy. Peter Schmitz, Duarte Gonçalves
	Role of geospatial information for disaster risk management as exemplified in recent large earthquakes in Japan Hiroshi Une, Takayuki Nakano
	T05-1-3 Evaluating earthquake-related ground failure mapping by combined traditional and modern methods
	Takayuki Nakano, Hiroshi Une, Kazuki Yoshida, Satoshi Fujiwara, Tomokazu Kobayashi

Miraikan
Plaza Heisei
*name...presenter

	T05-1-4	The Integrated Disaster Reduction Intelligent Service System and its Application Jiping Liu, Yong Wang, Mengmeng Liu, Shenghua Xu, Tao Jiang, Yang Gu
10:50-12:10		Cartography in the Mind Conference Room 2 (Plaza Heisei) ara Irina Fabrikant (University of Zürich)
	T06-1-1	Representations of Place in the Human Brain Amy Lobben, Megan Mcnally Lawrence, P. William Limpisathian
	T06-1-2	Using fMRI to Explore the Influence of Road Network Patterns on Geospatial Cognition Bing Liu, Weihua Dong, Lin Zhu, Huiping Liu, Liqiu Meng
	T06-1-3	Using Spatial Image Schemata in the characterization of spatial relations Maria Engracinda Dos Santos Ferreira, <u>Luciene Stamato Delazari</u>
	T06-1-4	Our global-scale cognitive map: is it influenced by our place of residence or education? Lieselot Lapon, Kristien Ooms, Philippe De Maeyer
10:50-12:10		Location Based Services II Uranus (Miraikan) eorg Gartner (TU Wien)
	T12-2-1	Location Based Services: Research Trends and Open Challenges Haosheng Huang, Georg Gartner, Jukka Krisp, Martin Raubal, Nico Van De Weghe
	T12-2-2	Trajectory-based POI recommendations for mobile maps Shane Loeffler
	T12-2-3	Collecting reliable training data to extract tourism strolling behaviour from smartphone GPS logs during walking Hisatoshi Ai, Hideki Kaji
	T12-2-4	Classifying complex road features in the context of car driver education Jukka M. Krisp, Andreas Keler
10:50-12:10		General approaches Mercury (Miraikan) eter Jordan (Austrian Academy of Sciences)
	T24-1-1	Cartographers and geographers as toponym users, creators, and promoters. A linguistic perspective on cartographic and textual dissemination of geographical names Wojciech Włoskowicz
	T24-1-2	On the SCJ report "Challenges for the national standardisation of geographical names in Japan" Kohei Watanabe, Kohei Okamoto, Akihiko Takagi, Takashi Morita, Shigeko Haruyama, Yoshiyasu Ida, Yumiko Takizawa, Hiroshi Tanabe, Takashi Todokoro, Yoshiki Wakabayashi
	T24-1-3	From Spatial to Platial Information Systems: For a Better Representation of the Sense of Place Yaïves Ferland, Mir Abolfazl Mostafavi
10:50-12:10		Urbanization and urban shrinkage Conference Room 3 (Plaza Heisei) omoko Kubo (University of Tsukuba)
	T32b-1-1	Urban cartography in the morphogenetic analysis of urban spaces: the case of the Boavista axis in the city of Porto Mário Gonçalves Fernandes, <u>Rui Passos Mealha</u>
	T32b-1-2	Housing challenges in shrinking and aging Japanese cities Tomoko Kubo
	T32b-1-3	Housing issue in shrinking Russian cities: mapping the reality TElena Batunova, Maria Gunko
10:50-12:10		The transition to modern mappings Conference Room 1 (Plaza Heisei) higeru Kobayashi (Osaka University)
	T36-2-1	Aerial Surveys and Geographic Information in Modern China Hajime Yamamoto
	T36-2-2	Mapping Reality and Virtuality: Paintings, Maps and Hydrographical Surveying about British and American Settlements of the Shanghai Bund, 1845-1860 Kam Wing Fung
	T36-2-3	Landscape-style Maps in Traditional Chinese Local Government Akihiro Osawa
	T36-2-4	The changing use-cases of medium and large-scale geological maps in Hungary Gáspár Albert

Tuesday, July 16



13:30-14:30	Keynote Presentation 1International Conference Hall (Plaza Heisei) /enkatesh Raghavan
14:50-16:10	Asia-3 Mapping and GIS in Asia II Conference Room 4+5 (Plaza Heisei) Chair: Anthony Yeh (The University of Hong Kong)
	Asia-3-1 Design of 2D Pedestrian Navigation Interface for 3D Pedestrian Navigation A.G.O. Yeh, Run Shi, Teng Zhong
	Asia-3-2 STORY OF CREATING GENDER ATLAS OF INDIA: Some Insights of a Principal Investigator Seema Mehra
	Asia-3-3 Research on Public Space Vitality Evaluation Method Based on Time-Space Trajectory Behavior Pattern Recognition Xia Zhang, Senqi Wang
	Asia-3-4 The Influence Analysis and Layered Extraction of Cognitive Landmarks Hong Fan, Jiani Ouyang
14:50-16:10	F01-3 Mapping the Ephemeral ······ Saturn (Miraikan)
	Chair: Nick Lally (University of Kentucky)
	Cristina M. Iosifescu Enescu, Lorenz Hurni
	Sounding out Place and Cultural Memory in Tempelhofer: Human Scale Elina Lex
	T01-3-3 Points Further North: An Acoustemological Cartography of Non-Place Michael Klaus Trommer, Graham Wakefield
	Mapping Perception of Place through Emotion, Memory, Senses, and the Imaginary Joanna Gardener, William Cartwright, Lesley Duxbury, Amy Griffin
14:50-16:10	TO2-3 National atlasesInnovation Hall (Miraikan)
	Chair: Qingwen Qi (National Atlases Editorial Office of China)
	T02-3-1 The new National Atlas of Hungary – volume Natural Environment Károly Kocsis, Zsombor Nemerkényi, <u>László Zentai</u> , Gábor Gercsák
	A new work of the National Atlas of Spain called Spain on Maps. A Geographic Synopsis has been published Noelia Pérez, Andrés Arístegui, <u>Pilar Sánchez-Ortiz</u> , Alfredo Del Campo
	T02-3-3 Topic Selection and Structure in the National Atlas of Switzerland Raphael Vomsattel, René Sieber, Lorenz Hurni
	T02-3-4 Creation of the National Atlas of the Arctic Andrey Tatarenkov
14:50-16:10	T04-2 Cartography and Children 2 Mars (Miraikan) Chair: Yaïves Ferland (Université Laval)
	Cartographical Knowledge and the training of Geography teachers Carla Cristina Reinaldo Gimenes De Sena, Barbara Gomes Flaire Jordão, Sonia Maria Vanzella Castella
	Liber chronicarum, Carta marina and other mappae mundi Beata Fijołek-Soska
	Geography education by the combination use of GIS and AR Koji Ohnishi, Hiroaki Akimoto, Yoshihiro Ugawa, Satoru Itoh
14:50-16:10	F05-2 Cartography in Early Warning and Crisis Management 2 ······ Venus (Miraikan) Chair: Anne RUAS (IFSTTAR)
	T05-2-1 Hazard-based images comparison methods for damage assessment in emergency mapping Jean-François Girres
	Mapping Violent Presence of Armed Actors in Colombia Javier Osorio, Mohamed Mohamed, Viveca Pavon, Susan Brewer-Osorio
	The Swiss joint information platform for natural hazards Philipp Angehrn, Sabina Steiner, Christophe Lienert
	T05-2-4 Spatial Data modelling to study and improve waste management after hurricanes. The case of French West Indies Anne Russ, Serge I homme

23

Anne Ruas, Serge Lhomme

Miraikan
Plaza Heisei
*name...presenter

14:50-16:10	T06-2	Wayfinding with landmarks:
	Chair: P	from the world to the map Conference Room 2 (Plaza Heisei) etr Kubíček (Masaryk University)
	T06-2-1	The Influence of Spatial Familiarity on Landmark Salience Sensibility Based on Eye Tracking Litao Zhu, Milan Konečný, Jie Shen, Zdeněk Stachoň, Hana Švedová
	T06-2-2	Experiment on People's Selection of Route Landmarks from Different Types of Geospatial Pictures Pyry Kettunen
	T06-2-3	Influence of Viewing Field on Zoom Levels in Pedestrian Orientation Task Using Smartphones Bonan Wei, <u>Jochen Schiewe</u>
	T06-2-4	Task-Oriented Display of Landmark Pictograms in Maps Julian Keil, Dennis Edler, Lars Kuchinke, Frank Dickmann
14:50-16:10	T09-1	GAM Research Agenda Miraikan Hall (Miraikan)
	Chair: X	Angela Yao (University of Georgia)
	T09-1-1	New Paradigm in Mapping: A Critique on Cartography and GIS Bin Jiang
	T09-1-2	Is there a paradigm shift for GIS data representation and analysis? Xiaobai Angela Yao
	T09-1-3	Methods for the Geographic Representation of Interpersonal Relationships and Social Life Clio Andris, Dipto Sarkar
14:50-16:10	T12-3	Location Based Services III Uranus (Miraikan)
	Chair: Ju	ukka Krisp (University of Augsburg)
	T12-3-1	The influence of user characteristics on spatial perception differences in 3D visual environments Lina Huang, Yanfang Liu, Shen Ying
	T12-3-2	Using Cartograms for Visualizing extended Floating Car Data (xFCD) Christian Röger, Jukka M. Krisp
	T12-3-3	Positioning Error in Mobile Phone Tracking Data with Consideration of Geographic Environment Factors Xiaoqing Sonq, Yi Long, Ling Zhang
	T12-3-4	Solution for indoor positioning using WIFI networks Carolina Aguilar Aravena, Luciene Stamato Delazari
14:50 16:10	T24 2	
14:50-16:10		Place names and identity
	T24-2-1	Toponyms' contribution to identity: The case study of Rabat (Morocco) Malak Alasli
	T24-2-2	Memory and local Identity: the Persistence of Colonial-Era Street Names in Hong kong after 1997 Wenchuan Huang
	T24-2-3	Mapping the core and periphery applied to a choronym (the case of Székely Land) Zsombor Bartos-Elekes
	T24-2-4	Unveil the 'lost toponyms' in the northern part of the Menoreh Mountains, Java, Indonesia Albina Apriadsa, Habib Sidiq Anggoro, Ari Cahyono, Rossaydiana Apriadna
14:50-16:10	T32b-2	2 Behavior and landscape of cities Conference Room 3 (Plaza Heisei)
	Chair: Ju	un Yamashita (Kyushu University)
	T32b-2-1	Spatial Analysis of Tourist Spots in Central Tokyo Using Online Geotagged Photographs from Flickr
		Bochra Bettaieb, Yoshiki Wakabayashiong
	T32b-2-2	Mapping foreign residents in Japan's major cities Yoshitaka Ishikawa
	T32b-2-3	Spatial-Temporal Landscape Analysis of Kallang-Seletar Transect, Singapore Tao Wang

Tuesday, July 16



14:50-16:10	T24/25 4. The frontier of groundscurred generated
14.50-16.10	T34/35-1 The frontier of crowdsourced geospatial information Conference Room 1 (Plaza Heisei)
	Chair: Yuichiro Nishimura and Toshikazu Seto (Nara Women's University and University of Tokyo)
	T34/35-1-1 Mobile Tools for Community Scientists Maria Antonia Brovelli, Candan Eylul Kilsedar, Francesco Frassinelli
	T34/35-1-2 Potential of crowdsourced data for integrating landmarks and routes for rescue in mountain
	areas <u>Marie-Dominique Van Damme,</u> Ana-Maria Olteanu-Raimond, Yann Méneroux
16:40-18:00	Asia-4 Asia GIS Business Meeting Conference Room 4+5 (Plaza Heisei) Chair: Anond Snidvongs (GISTDA, Thailand)
16:40-18:00	T01-4 Alternative Urban Cartographies Saturn (Miraikan)
	Chair: Joanna R Gardener (Swinburne University of Technology and RMIT University)
	"Buoyant Cartographies": Strata-Mapping the Detroit River Border Taien Ng-Chan
	T01-4-2 Mapping Heterotopia: Port B's Excavation of Asia in Tokyo Sharon Hayashi
	T01-4-3 Mapping as a visual arts practice: social geographies of contemporary Beirut <u>Lee Frederix</u>
16:40-18:00	T02-4 Historical Atlases
	T02-4-1 Historic Atlases of Polish Towns - status at the end of 2018
	Zenon Kozieł, Radosław Golba, Agnieszka Pilarska, Roman Czaja
	T02-4-2 Unknown Unknowns in Map Preparation for Historical Atlases Pavel Seemann, Tomas Janata
	T02-4-3 Creating a Digital Atlas of French Public Architecture (1795 – 1840) Lena Krause
16:40-18:00	T04-3 Cartography and Children 3
	The importance of History of Cartography in the Geography teaching Carla Cristina Sena
	T04-3-2 Geoliteracy, Cartology, and a Mobile Serious Game Yaïves Ferland, Margot Kaszap
16:40-18:00	T05-3 Cartography in Early Warning and Crisis Management 3 Venus (Miraikan)
	Chair: Apostolos Papakonstantinou (Aegean University)
	T05-3-1 Visualization of fire brigade interventions based on statistical data <u>Łukasz Wielebski</u>
	T05-3-2 Online Hazard Maps, Risk Communication, Acceptance and Usage Continuance Intention Model: A Selected Review of Literature Kartika Puspita Sari, Hidehiko Kanegae
	T05-3-3 Cartographies of Genocide Alberto Giordano
	T05-3-4 Mapping refugee litters in the eastern coast of Lesvos using UAS, an emerging marine litter problem. Apostolos Papakonstantinou, Konstantinos Topouzelis, Michaela Doukari, Olympos Andreadis
16:40-18:00	T06-3 Maps, mountains and routing Conference Room 2 (Plaza Heisei)
10.70-10.00	Chair: Pyry Kettunen (Finnish Geospatial Research Institute (FGI), National Land Survey of Finland)
	T06-3-1 Deconstructing the relief inversion effect: Contributors of the problem and its solutions Arzu Coltekin, Gianna Hartung, Martina Meyer
	T06-3-2 Improving the search for victims in mountain with geovisualization and competing hypotheses management
	Matthieu Viry, Marlène Villanova-Oliver, Jacques Gautier, Matthew Sreeves, Paule-Annick Davoine
	T06-3-3 Evaluation of Map Signs for Evacuation Purposes Zdeněk Stachoň, Petr Kubicek, Hana Svedova, Jie Shen, Xinqian Wu, Milan Konecny

24

Miraikan
Plaza Heisei
*name···presenter

	A framework for automatic Stefan Fuest, Monika Seste	ally visualizing and recommending efficient routes
16:40-18:00	T09-2 Flood mapping and Chair: Clio Andris (Geogia Institute of	water system Miraikan Hall (Miraikan) of Technology)
	T09-2-1 A Mid-Axis extraction of he Hai Hu, Lili Song, Zonglin Y	eterogeneous river network data with topological consistency n, Min Yang
	VULNERABILITY MAPPING	ON SUPPORT SYSTEM IN THE ANALYSIS OF FLOOD RISK AND IN SULEJA, NIGER STATE, NIGERIA Ira Khaliel Umar, Ado Usman Kibon
	T09-2-3 Modelling and Mapping Ele Michael Edward Hodgson, S	usive Locations of Historic Water-Powered Grist Mills Silvia Piovan
	T09-2-4 Spatio-Temporal Mapping Emirates University M. M. Yagoub	of Water Consumption at Public Institutions: Case of the United Arab
16:40-18:00	T12-4 Location Based Ser Chair: Tinghua Ai (Wuhan University	vices IV······ Uranus (Miraikan)
	T12-4-1 Floating Car Data and Fuz: Maja Kalinic, Jukka M. Krisp	ry Logic for classifying congestion indexes in the city of Shanghai
	T12-4-2 Combining Location2Vec v Shanshan Han, Fu Ren, Qir	vith LSTM to predict next locations from trajectory data gyun Du
	T12-4-3 A Method for extracting mo	ulti-scale stay feature of trajectory based on OPTICS
16:40-18:00	T24-3 Place names and m Chair: Cosimo Palagiano (Sapienza	ap design·····Mercury (Miraikan) University of Rome)
		xt Design Choices and Categories in Multi-Scale Maps
		nent of Geographical Name Information Using Vector Tile Format
	T24-3-3 Point Label Placement on Tinghua Ai, Yingzhe Lei	Hexagonal Map Grids
	Indonesia	pport monitoring of the regional dynamic in Magelang, Central Java, Apriadna, Yuniarsita Setyo Wulandari, Siti Martha Uly Br Sinaga
16:40-18:00	T32b-3 Urban governance, dev	relopment, and mapping platform Conference Room 3 (Plaza Heisei)
	Chair: Jun Tsutsumi (University of T	1 7 11 01
	case study from Japan	ess of geographic information quality and its effect on data quality: a
	T32b-3-2 Challenges in creating a 3	D participatory platform for urban development nsand, Maryam Lotfian, Olivier Ertz, Florent Joerin
	T32b-3-3 UFPR CampusMap: a labo	ratory for a Smart City developments eonardo Ercolin Filho, Ana Luiza Stamato Delazari Skroch
	T32b-3-4 Mapping Building Roof ov Segmentation and Footpri Yuchu Qin, Shuai Gao, Miao	
16:40-18:00		on and volunteered geographic information ··· Conference Room 1 (Plaza Heisei) nal Agriculture and Food Research Organization)
	T34/35-2-1 A Climate Event Portal for Andreas Divanis, Liqiu Men	Citizen Science
	T34/35-2-2 Web Cartography going pu cartographic prosumers	blic: Developing a Massive Open Online Course (MOOC) for
	Lorenz Hurni, Charalampos T34/35-2-3 Auto-filtering validation in	citizen science biodiversity monitoring: a case study
		sand, Olivier Ertz, Simon Oulevay, Thibaud Chassin

Tuesday, July 16

Miraikan
*name···presenter

Poster

8:30-18:00	Poste	r Session P1 Jupiter (Miraikan)
		Living Among the Dead in the Manila North Cemetery: A Cartographic Re-Imagination Patricia Ocampo Algura
	P1-02	Mapping vanished mountain shapes —The struggle between limestone mining and establishing a natural park at Mount Bukō— Hiroko Toyota, Daiki Ito, Shuya Suzuki, Ryohei Hara, Junxiang Wang
	P1-03	
	P1-04	Social-Environmental Atlas of the Lençóis Maranhenses area in Northeastern Brazil. First results of a methodological approach. Reinaldo Paul Pérez Machado
	P1-05	2022
	D4 00	W. Andrew Marcus, James E. Meacham, Justin T. Menke, Aleathea Y. Steingisser, Ann E. Rodman
	P1-06	Atlas of Indonesian Batik: Javanese Batik Candra Sari Djati Kartika, Zulfa Nur'Aini 'Afifah, Adriati Annisa Utami
	P1-07	Development of an online learning environment for geography and geology using Minecraft Junko Iwahashi, Yoshiharu Nishioka, Daisaku Kawabata, Akinobu Ando, Hiroshi Une
	P1-08	1/30 scale of Japan topography model realized with Minecraft Yoshiharu Nishioka
	P1-09	National map contest for cartographic education Takuma Uda, Takaki Okatani
	P1-10	Variation of Geospatial Representation of Community Hazard Maps with Disaster Prevention Activities <u>Toru Murayama</u>
	P1-11	3D Interactive Visualization Method of Urban Waterlogging Based on Cesium Xu Zhang, Wei Zhou, <u>Jie Shen</u> , Lukáš Herman, Yixian Du
	P1-12	Anticipating the Flood. Community-based cartography for disaster flood events in Argentina. Ignacio Agustin Gatti, Federico Ariel Robledo, Sol Hurtado, Julieta Caneva, Diego Moreira, Mariano Re, Elodie Briche, Magdalena Falco, Leandro Kazimierski, Anna Paula Micou
	P1-13	Geomorphological maps as the basis of hazard mapping in Japan Yohta Kumaki, Sumiko Kubo
	P1-14	A tool for generating testable pop-out effects in geovisual displays Tumasch Reichenbacher
	P1-15	everyday travel
		Kaito Yoshida, Madoka Nakajima, Takashi Morita
	P1-16	Context-Aware POI Sequence Recommendation with Attention-Based Neural Network Jianfeng Huang, Yuefeng Liu, Yue Chen, Chen Jia
	P1-17	No Sudden Audio Switch Preventing discontinuous POI audio playing in LBS Ruochen Si, Masatoshi Arikawa, Hideki Kaji, Tianqi Xia, Ryosuke Shibasaki
	P1-18	Understanding landmark types in human navigation from a database perspective Hao Lyu, Wangshu Wang
	P1-19	An interactive map of Tunisian toponymy. Mohsen Dhieb
	P1-20	Mobile Geographic Visualization Service for Marine Safety Information based on Geo-Location Based Augmented Reality Jaeseong Ahn, Hwahwan Kim, Jeongyun Lee
	P1-21	Managing coverage holes in IoT monitoring sensor networks Roya Habibi, Ali Asghar Alesheikh

26

P1-22 Updating of mountain trails on the "Digital Japan Basic Map" using big data of walking paths Kiyoaki Nakaminami, Koji Otsuka, Yoshikazu Honda

P1-23 How to read 'Emotional Cartographies': Rethinking (Carto)graphic Representation and Semantics Nevena Markovic



P1-24	Urban scene classification of high-resolution remote sensing images combined with spatial co-
	occurrence of POI
	Yu Su, Yanfei Zhong
D4 05	

- P1–25 Method of Indoor Map Unified Mathematics Basic Transformation Based on Transitional Projection Plane
 Weixin Sun, Zhiyong Xue, Heyuan Li
- P1–26 Research of Ubiquitous Information Aggregation Mechanism for Location Based Service Zhiyong Xue, Weixin Sun, Heyuan Li
- P1–27 The design and auto map-making technology for deformed traffic route map Xianhua Cai, Yuan Zhang, Xiao Fu

Wednesday, July 17

Miraikan
*name···presenter

8:30-10:20	T01-5 Constructions & Abstractions Saturn (Miraikan) Chair: William Cartwright (RMIT)
	T01-5-1 Geovisualizing space and time in a science-art exhibit Javier A. Arce-Nazario
	T01-5-2 Project "What connects us to the world?" : Constructions of artistic cartographic representations Vânia L.C.A. Souza, Maria R.M. Matos
	T01-5-3 Projecting emotions from artworks to maps using neural style transfer Edyta Paulina Bogucka, Liqiu Meng
	T01-5-4 Mapping dynamic, non-Euclidean spaces Nick Lally, Luke Bergmann
8:30-10:20	T02-5 Statistical and Political AtlasesInnovation Hall (Miraikan) Chair: Oren Raz (Central Bureau of Statistics Israel)
	T02-5-1 Statistical Atlas of Poland and statistical atlases of voivodships Maciej Zych, Katarzyna Medolińska
	Retro-atlases II: a new edition of the first Statistical Atlas of Switzerland (1897) Olaf König
8:30-10:20	T07-1 Educational resources Venus (Miraikan)
	Chair: Laszlo Zentai (Secretary-General & Treasurer ICA, Hungary)
	T07-1-1 An analysis of the representation of sustainable development goals in textbook maps and atlases in educational contexts Sandra Sprenger, Carina Peter
	T07-1-2 Solar System Cartography for High School Education: A Dual Scale Approach Stephan Wondrak
	T07-1-3 The Introduction Chapter of the Swiss World Atlas 2017 - An Innovative Cartographic Education Tool in Switzerland Christian Hapharling Katharina Happagelor Lorenz Hurni
	Christian Haeberling, Katharina Henggeler, Lorenz Hurni
8:30-10:20	T09-3 Raster Data Analysis
	T09-3-1 Run length coding and efficient compression of hexagonal raster data based on Gosper curve Rui Xin, Tinghua Ai
	T09-3-2 Rural Road Extraction using Object Based Image Analysis (OBIA): A case study from Assam, India
	Ankita Medhi, Ashis Kumar Saha
	T09-3-3 A fast and simple algorithm for calculating flow accumulation matrices from raster digital elevation models Guiyun Zhou, Wenyan Dong, Hongqiang Wei
	T09-3-4 Validating the vertical quality of SRTM digital elevation model of the Mirim Lagoon hydrographic
	basin Andrea Lopes Iescheck, Patricia Andréia Paiola Scalco
0.00.40.00	
8:30-10:20	T13-1 Map Design I: Perception and Cognition Uranus (Miraikan) Chair: lan Muehlenhaus (University of Wisconsin-Madison)
	T13-1-1 Methods and tools for automated production of origin-destination flow maps <u>Daniel M Stephen</u> , Bernhard Jenny
	T13-1-2 A comparative analysis of visualization methods of travel time for schematic road map Xiaotong Hou, Peng Ti
	T13-1-3 Cargo flow maps: design principles and automated generation <u>Timofey Samsonov</u> , Platon Yasev
	T13-1-4 Another new design for an old map Kenneth Field, William Cartwright
8:30-10:20	T18-1 Relief representation
	T18-1-1 Standard Elevation Models for Evaluating Terrain Representation Patrick Kennelly, Tom Patterson, Alexander Tait, Bernhard Jenny, Daniel Huffman, Sarah Bell,

Brooke Marston

Wednesday, July 17

Miraikan
Plaza Heisei
*name...presenter

	T18-1-2 Analysis of Relief Shading Tools and Methods for Terrain Representation Marianna Farmakis-Serebryakova, Lorenz Hurniight
	T18-1-3 Contour Lines Generation in Karstic Plateaus for Topographic Maps Guillaume Touya, Hugo Boulze, Anouk Schleich, Hervé Quinquenel
	T18-1-4 Visualizations of the Doblar Accumulation Basin Based on the UAV Survey Klemen Kozmus Trajkovski, Gašper Štebe, <u>Dušan Petrovič</u>
8:30-10:20	T19-1 Open source geotechnologies in CartogrphyMercury (Miraikan) Chair: Claudia Robbi Sluter (Federal University of Rio Grande do Sul - UFRGS (Brazil))
	T19-1-1 The advancement of utilizing geospatial information via GSI Maps Hirosato Mogi
	T19-1-2 GIS Maps as Powerful Curriculum Artefacts Mary Fargher
	T19-1-3 Historical map viewer technology that guarantees nonlinear bijective conversion without distortion Kohei Otsuka
	T19-1-4 Reproducible Workflow for Cartography - Migrants Deaths in the Mediterranean sea Timothée Giraud, Nicolas Lambert
9:20-10:20	Asia-5 Second Asia GIS Keynote Conference Room 4+5 (Plaza Heisei) Chair: Jianya GONG (Wuhan University)
	Asia-5-1 Scaling Geospatial Analysis for SDGs with Space Infrastructure Ryosuke Shibasaki (The University of Tokyo)
9:20-10:20	T26-1 User Issues in Representation Design I Conference Room 2 (Plaza Heisei) Chair: Robert Roth (University of Wisconsin)
	T26-1-1 How does the enumeration unit size influence spatial pattern recognition in choropleth maps? User study Izabela Karsznia
	T26-1-2 Choropleth map - which data type should I use? Tomasz Nowacki
9:20-10:20	T42-1 Geospatial web data ······ Conference Room 3 (Plaza Heisei) Chair: Hideyuki Fujita (The University of Electro-Communications)
	T42-1-1 Research on Deep Web POI Acquisition based on Retrieving Word Optimization and Spatial Adaption
	Yong Wang, Jiping Liu, An Luo, Yuanhui Cao T42-1-2 Analysis of Tourists' Image of Seoul with Geotagged Photos using Convolutional Neural
	Networks Dongeun Kim, Youngok Kang, Yearim Park, Nayeon Kim, Juyoon Lee, Nahye Cho
	T42-1-3 Semantic trajectory inference from geo-tagged tweets Qunying Huang, Xinyi Liu
10:50-12:10	Asia-6 Mapping and GIS in Asia III Conference Room 4+5 (Plaza Heisei) Chair: Qiming ZHOU (Hong Kong Baptist University)
	Asia-6-1 Formal Analysis and Optimized Visual Design of Graticule Yifan Chen, Feiran Sun, Junfan Jiang
	Asia-6-2 Geographic Knowledge Graph Embedding with Geospatial Features Peiyuan Qiu, Feng Lu, Li Yu, Jialiang Gao, Shengjie Zheng
	Asia-6-3 Wind impact visualization and analysis for Typhoon during 2008-2017 in Shenzhen, south China Jun Liu, Qiming Zhou
	Asia-6-4 An Estimation of Housing Vacancy Rate in China Using NPP- VIIRS Nighttime Light Data and OpenStreetMap Data <u>Luyao Wang</u> , Hong Fan
10:50-12:10	T02-6 Educational and Ecological Atlases
	Chair: Vit Vozenilek (Palacký University Olomouc) T02-6-1 The Republic of Indonesia Territorial Atlas as Geoliteration Tools for the Adolescents
	Fakhruddin Mustofa, Ellen Suryanegara, Niendyawati Niendyawati, Mulyanto Darmawan T02-6-2 Swiss World Atlas in Class Room - How to teach with maps
	Wenke Zimmermann, Lorenz Hurni

Wednesday, July 17



	T02-6-3	Rethinking the Place of students intermediated by the Geographic, Historical and Cultural School Atlas of the Federal District, Brasília, Brazil Vânia L.C.A. Souza, Cristina M.C. Leite, Míriam A. Bueno
	T02-6-4	Fauna on the maps of Russia and its Arctic Region Tamara Vereshchaka, Olga Kulagina, A.L. Stepanchenko
10:50-12:10	T07-2	Educational consepts ······ Venus (Miraikan)
	Chair: G	ertrud Schaab (Deputy Dean for Research, Karlsruhe University of Applied Research, Germany)
	T07-2-1	Strategies for teaching cartography from theory and practice Jeff T Howarth
	T07-2-2	Contemporary challenges in cartographic education David Fairbairn
	T07-2-3	Envisioning the future of academic cartographic education Georg Gartner, Menno-Jan Kraak, Dirk Burghardt, Liqiu Meng, Juliane Cron, Corne Van Elzakker, Britta Ricker
	T07-2-4	ANALYTICAL BACKGROUND FOR DEVELOPING A BODY OF KNOWLEDGE FOR CARTOGRAPHY Harold Moellering
10:50-12:10		Network Analysis (I) Miraikan Hall (Miraikan) lio Andris (Georgia Institute of Technology)
	T09-4-1	Understanding the integration of buses and metro systems using smart card data <u>Diao Lin</u> , Ruoxin Zhu
	T09-4-2	Uncovering Community Structure in Geospatial Networks: A Case Study of Urban Bus Networks in Hangzhou, China Yujing Wang, Fu Ren, Qingyun Du
	T09-4-3	Shadow analysis of buildings over urban express way by using three-dimensional GIS - To study the distribution of long remained snow cover that made express way close for five days Daichi Shiroki, <u>Hiroshi Masaharu</u>
	T09-4-4	FINDING AN ALTERNATE ACCESS ROUTE FROM IKIRE TO GBONGAN USING GEOSPATIAL TECHNIQUES Nureni Babatunde Amoo
10:50-12:10		Map Design II: Flows and Schematics Uranus (Miraikan) enneth Field (Esri Inc.)
	T13-2-1	Design, Dissemination, and Disinformation in Viral Maps Anthony C Robinson
	T13-2-2	Emotion maps William Edward Cartwright
	T13-2-3	User Preferences for Bus Map Design: Evidence from a Map Usability Study Mohd Shahmy Mohd Said, David Forrest
10:50-12:10		Mapping mountain and outdoor activities Mars (Miraikan) ušan Petrovič (University of Ljubljana)
	T18-2-1	ALBINA The White Goddess – Mapping and Communicating Avalanche Risk in the European Alps Karel Kriz
	T18-2-2	Proposals for enhancements of topographic maps for high alpine tours Stephan Wondrak
	T18-2-3	Cross-border topographic mapping, cross-border orienteering: the Hungarian overview László Zentai, Gábor Gercsák
10:50-12:10		User Issues in Representation Design II Conference Room 2 (Plaza Heisei) denek Stachon (Masaryk University)
		Evaluating rainbow colour scheme in social data mapping Izabela Golebiowska
	T26-2-2	How colour palettes in maps are re-coloured by daltonization methods Anne Kristin Kvitle
	T26-2-3	Numbers on maps as a new cartographic technique: helpful or harmful for users? An empirical study Jolanta Korycka-Skorupa

30

Wednesday, July 17

Miraikan
Plaza Heisei
*name...presenter

	T26-2-4	The Specifics of Cartographic Semiology in Tactile Maps Alena Vondrakova, Radek Barvir, Jan Brus
10:50-12:10	T30-1	GIS, Remote Sensing and Cartographic Theory, Methodology and Applications (1) Saturn (Miraikan)
	Chair: Ta	akashi Oguchi and Tzai-Hung Wen (Univ. Tokyo, Japan, National Taiwan Univ.)
	T30-1-1	Extraction of knowledge on spatial distribution and spatial relationship from scanned topographic map using Convolutional Neural Networks Hao Wu, Hongguo Jia
	T30-1-2	Semantically Enriched Simplification of Trajectories Rajesh Tamilmani, Emmanuel Stefanakis
	T30-1-3	Third dimension of a map Karel Jedlička
	T30-1-4	Image Spectrometry and Copernicus data for Heritage Mapping in the Jarama Valley, Spain Juan Gregorio Rejas, Francisco Javier Gonzalez, Pilar Sanchez-Ortiz
10:50-12:10		Visualization and Analysis of Geographical Process (1)Mercury (Miraikan) pichi Tanaka (Ibaraki University)
	T31-1-1	Time-space Visualization of Automobile and Airplane Travel Time from Chicago to Various Destination Cities Stella W. Todd, Alex Yetsko, Claire Hay
	T31-1-2	An Analysis of Movement by Visualizing Spatio-Temporal Characteristics of Logdata Nahye Cho, Youngok Kang
10:50-12:10	T34/35	5-3 Analysis of OpenStreetMap contribution and
		data trustworthiness Conference Room 1 (Plaza Heisei)
	Chair: M	aria Antonia Brovelli (Politecnico di Milano)
	T34/35-3-1	Temporal-spatial Analysis of Contributors' Mapping Behavior for Building Data in OpenStreetMap Jin Xu, Qi Zhou
	T34/35-3-2	Spatial-temporal Evolution and Completeness Analysis of OpenStreetMap Building Data in China from 2012 to 2017 Qi Zhou, Yuanjian Tian
	T34/35-3-3	Pedestrian Traffic Flow Prediction based on ANN Model and OSM data Achituv Cohen, Sagi Dalyot
	T34/35-3-4	Integrating spatial accessibility estimates derived from crowdsourced, commercial, and authoritative geo-datasets: Case study of mapping accessibility to urban green space in the Tokyo-Yokohama area
		Brian Alan Johnson, Rajarshi Dasgupta, Shizuka Hashimoto, Pankaj Kumar, Akio Onishi
10:50-12:10		Designing data driven maps Conference Room 3 (Plaza Heisei) omas Renznik (Masaryk University)
	T42-2-1	Designing maps with fictional and real road intersections for the evaluation of countdown timer displays for bicyclists Andreas Keler, Georgios Grigoropoulos, Heather Kaths, Klaus Krämer, Jakob Kaths, Matthias Spangler, Fritz Busch
	T42-2-2	Enriching complex road intersections from OSM with traffic-related behavioral information Andreas Keler, Georgios Grigoropoulos, Dominik Mussack
	T42-2-3	Automatic Generation of Photorealistic Image Fillers for Privacy Enabled Urban Basemaps using Generative Adversarial Networks Amgad Agoub, Yevgeniya Filippovska, Valentina Schmidt, Martin Kada Andreas Keler, Georgios Grigoropoulos, Dominik Mussack
	T42-2-4	Innovative Geospatial and Cartographic Approaches to Identification, Analysis, and Visualisation of Land Degradation <u>Tomas Reznik</u> , Milan Konecny, Karel Charvat
13:30-14:30	Keyno Steve Co	te Presentation 2 ······International Conference Hall (Plaza Heisei)

Wednesday, July 17



14:50-16:10		Mapping and GIS in Asia IV Conference Room 4+5 (Plaza Heisei) rosuke Shibasaki (The University of Tokyo)
		Automatic recognition of syntactic patterns of natural language spatial relations based on random forest machine learning algorithm Hong Fan, Dan Guo, Jiani Ouyang
		Urban Informatics, a Attempt in the Big Data Era Yang Yue, Qingquan Li, Renzhong Guo
		A Cloud Model based Landslide Risk Level Assesment method Jing Geng, Wenxia Gan, Haning Yuan, Jiakai Yang
		What are the Focuses in GIS for the Last 10 Years ?: Extracting Key-phrases from Scientific Articles
44.50 40.40		Li Yu, Feng Lu, Caihong Deng, Zhipeng Dong
14:50-16:10		Map design, emotions and decision-making ··· Conference Room 2 (Plaza Heisei) ny Griffin (RMIT University)
		The significance of shape in cartographic communication Silvia Klettner
		Effects of valence on selecting and memorizing spatial information from road maps Andrea Binn
		Emotional responses to climate change map framing using facial emotion recognition technology Carolyn S Fish, Amy L Griffin
		How are map-based decisions influenced by uncertainty visualization in risky and time-critical situations? Michelle Korporaal, Sara Irina Fabrikant
14:50-16:10		Cartgraphic topics for wider audiences
	T07-3-1	Geospatial Literacy in Africa-Nigeria Raimi Abidemi Asiyanbola
	T07-3-2	Digital sketch maps in teaching GIS for law enforcement students Andrea Pődör, László Zentai, Erika Gál
	T07-3-3	Orienteering in Geography Education in Japanese High School Taketo Kobayashi
		Challenges for First Time GIS User among Student Teachers Mengieng Ung
14:50-16:10		Network Analysis (II)
		MODELING AND ANALYSIS OF SEMANTICALLY ENRICHED SIMPLIFIED TRAJECTORIES USING GRAPH DATABASES Rajesh Tamilmani, Emmanuel Stefanakis
		Data Cleansing Method for Sparse Trajectory Data: A Case Study of Shared Electric Bicycles in Tengzhou Zhaoxin Dai, Weixiang Peng, Chengcheng Zhang
	T09-5-3	Analysis on the Riding Characteristics of Mobike Sharing Bicycle in Beijing City, China Min Cao, Mengxue Huang
		An Improved Algorithms of Stroke Generation Considering Multi-level Information Quantity Liu Yi, Li Wen Jing, Lin Zhi Yong
14:50-16:10		Map Design III: Thematics
	T13-3-1	Image of Excellence – Developing Wine Maps for Austria Karel Kriz
	T13-3-2	Thematic Mapping: This Is My Truth Tell Me Yours Kenneth Field
		Central Park Squirrel Census Maps
		Nathaniel Garnett Slaughter Iv

Wednesday, July 17

Miraikan
Plaza Heisei
*name...presenter

14:50-16:10		New Approaches in Topographic Mapping
		Towards sustainable topographic mapping Haico Van Der Vegt, Paula Dijkstra, Ton Van Helvert
	T23-1-2	Cartographic support of design, construction and operation of underground gas storage in rock salt
		Tamara Vereshchaka, Marina Bakanova, A.L. Stepanchenko
	T23-1-3	Digital processing of old topographical maps for the reference base for quantitative and qualitative studies of landscape changes Dariusz Lorek, Beata Medyńska-Gulij, Paweł Cybulski, Tymoteusz Horbińs
	T23-1-4	DEM based Terrain Sketch Mapping in a Loess Landform By Considering visual hierarchy and feature generalization Cheng Yi Han
14:50-16:10	T30-2	GIS, Remote Sensing and Cartographic Theory, Methodology and Applications (2) Saturn (Miraikan)
	Chair: Ta	akashi Oguchi and Tzai-Hung Wen (Univ. Tokyo, Japan, National Taiwan Univ.)
	T30-2-1	WebGL
	T20.2.2	Deguo Su, Beibei Tan, Debao Yuan, Yong Wang Director and visualization of point combale based on anoticl distribution above to a control of the comband of
	T30-2-2	Displacement and visualization of point symbols based on spatial distribution characteristics Haipeng Liu, Yi Long, Yi Zheng
	T30-2-3	Improvements to Information Entropy for Raster Spatial Data: A Thermodynamic-based Evaluation Hong Zhang, Peichao Gao, Zhilin Li
	T30-2-4	Boltzmann Entropy for the Spatial Information of Raster Data Peichao Gao, Hong Zhang, Zhilin Li
14:50-16:10	T31-2	Visualization and Analysis of Geographical Process (2) ······Mercury (Miraikan)
		anjula Ranagalage (Rajarata University Sli Lanka)
	T31-2-1	The Spatial Relationship between Land Surface Temperature and Land Use/Cover Types in Sapporo City, Japan Ruci Wang, Yuji Murayama
	T31-2-2	Evaluating Bi-temporal Dynamics and Trend of Urbanization-induced Land Cover Temperature in Shanghai, China Fei Liu, Yuji Murayama
	T31-2-3	Geographical Change of the Japanese National Land in the 200 Years Using INŌ's Map with GIS Yuji Murayama, Yuki Iwai
14:50-16:10	T34/35	5-4 Geomedia studies using volunteered
	Chair: H	geographic information Conference Room 1 (Plaza Heisei) olger Jens Kumke (Technical University Munich)
	T34/35-4-1	Linking picture with text: tagging flood relevant tweets for rapid flood inundation mapping Xiao Huang, Cuizhen Wang, Zhenlong Li
	T34/35-4-2	Social Media for Sensing: Do Tweets Represent Events at Geo-Tagged Locations? Morteza Karimzadeh
	T34/35-4-3	Finding cultural heritage traces from modern social media Francisco Porras Bernardez, Georg Gartner, Nico Van De Weghe, Steven Verstockt
14:50-16:10		Theoretical Cartography 1Innovation Hall (Miraikan) eorg Gartner (Technical University Vienna)
	T39-1-1	Functional Cartography – About the quality of maps from the era of artefacts to the era of services and beyond Georg Gartner
	T39-1-2	
	T39-1-3	From third-person to first-person cartographies with immersive virtual environments Florian Hruby

Wednesday, July 17



14:50-16:10	T42-3 Sensing and data analysis Conference Room 3 (Plaza Heisei) Chair: Akira Sasagawa (Geospatial Information Authority of Japan)
	T42-3-1 Analysis of Travel Patterns of Seoul Tourists by Trajectory Data Mining Juyoon Lee, Youngok Kang, Nayeon Kim, Dongeun Kim, Yearim Park
	T42-3-2 Air pollution potential hot zone evaluation model based on environmental sensing IoT Chi-Chieh Peng, Tzai-Hung Wen
	T42-3-3 Exploring Urban Dynamics from Bluetooth Tracking Data: A Case Study of Austin, Texas Yihong Yuan, David Mills
	T42-3-4 Extraction of Newly-built Roads Using Probe Data Shuto Sugai, Sho Takahashi, Mayumi Noguchi, Akira Sasagawa
16:40-18:00	T06-5 Optimizing map design for end users · · · · · · · Conference Room 2 (Plaza Heisei) Chair: Sidonie Christophe (Institut Nationale Geographique)
	T06-5-1 Coincident Visualization of Uncertainty and Value for Point Symbols Petr Kubíček, Milan Konečný, Jie Shen, Zdeněk Stachoň, Xinqian Wu
	T06-5-2 Grid overlays reduce bias in mental representations of topographic maps Lars Kuchinke, Julian Keil, Dennis Edler, Anne-Kathrin Bestgen, Frank Dickmann
	T06-5-3 Using Area Cartograms in Teaching Geography in Secondary Schools
	Anna Markowska T06-5-4 Creating and evaluating web-based visualizations of multi-dimensional spatiotemporal data Jan Wilkening, Keni Han, Mathias Jahnke
16:40-18:00	T07-4 Cartographic education supporting specific activities ··· Venus (Miraikan) Chair: Tao Wang (Associate Dean for Education and International Affairs, Capital Normal University, Beijing, China)
	T07-4-1 Educational resources of Cartography and Geography in the IGN of Spain Ana Velasco-Tirado, Celia Sevilla-Sánchez
	T07-4-2 NOAA's Certification program in Marine Cartography Shachak Peeri, John Nyberg, Neil Weston
	T07-4-3 International Cartography Master graduates starting their career <u>Juliane Cron</u> , Liqiu Meng, Edyta Bogucka, Georg Gartner, Dirk Burghardt, Menno-Jan Kraak, Corné Van Elzakker, Britta Ricker
16:40-18:00	T09-6 Analysis and modeling of air quality and landscape ··· Miraikan Hall (Miraikan) Chair: Lei Zou (Texas A&M University)
	T09-6-1 Data-driven regionalization for analyzing the spatiotemporal characteristic of air quality in China Sheng Li, Jiangtao Liu, Chao Wu
	T09-6-2 Extracting relationship between air pollution and precipitation using spatio-temporal analysis in Tehran metropolis Shokouh Dareshiri, Mohammadreza Sahelgozin, Maryam Lotfian, Jens Ingensand
	T09-6-3 Scale Effects on Land Loss Modeling in the Mississippi River Delta Nina SN. Lam, Heng Cai, Lei Zou, Kam-Biu Liu
16:40-18:00	T13-4 Map Design IV: Content
	T13-4-1 Banal Cartography: A Critique of Quantitative Content Analysis in Contemporary Cartographic Research Ian Muehlenhaus
	T13-4-2 Ten Telltale Signs of Novice Cartography Aileen R. Buckley
	T13-4-3 Quantifying Emotion: Survey Methods and Sentiment Analysis in Cartographic Design Research Cary Leonard Anderson
16:40-18:00	T23-2 Topographic Mapping of Urban Environments · · · · · · Mars (Miraikan) Chair: Anja Hopfstock (Federal Agency for Geodesy and Cartography)
	T23-2-1 Analysing the Symbology of Soviet Military City Plans Martin Davis, Alexander J Kent
	T23-2-2 The Soviet Military Plan of Tokyo (1966) Alexander James Kent

International Cartographic Conference

ICC - 2 0 1 9

International Cartographic Conference

Wednesday, July 17

Miraikan Plaza Heisei *name...presenter

T23-2-3 A proposal of topog	graphic map symbols for large-scale maps of urban areas in Brazil
Claudia Robbi Slute	r, Silvana Philippi Camboim, Andrea Lopes Iescheck, Luciane Borges Pereira

Measuring user preferences in virtual reality (VR): 2D versus 3D urban geovisualizations of topographic data

Alexander James Kent, Lukasz Halik

16:40-18:00 T30-3 GIS, Remote Sensing and Cartographic Theory, Methodology and Applications (3) Saturn (Miraikan)

Chair: Tzai-Hung Wen and Takashi Oguchi (National Taiwan Univ., Univ. Tokyo, Japan)

T30-3-1 Automatic Change Detection Based on Edge Information Using Two Different Types of Ortho Image

Akira Sasagawa, Shuto Sugai, Mayumi Noguchi

T30-3-2 A novel spatial recurrent neural network for hyperspectral imagery classification Andong Ma, Anthony M. Filippi

T30-3-3 Application of Method for Calculating Sky View Factor Using Google Street View: Relation Between Sky View Factor and Physical Elements in Urban Space Shoko Nishio. Fumiko Ito

T30-3-4 Practice of a GIS education program for junior and senior high school students Hiroyuki Yamauchi, Takashi Oguchi, Yasutaka Haneda

16:40-18:00 T31-3 Visualization and Analysis of Geographical Process (3) ··· Mercury (Miraikan)

Chair: Yuji Murayama (University of Tsukuba), S.I.S. Subasinghe (University of Peradeniya)

Spatial Analysis of Urbanization in Major Asian and African Cities Manjula Ranagalage, Yuji Murayama

The Impact of landscape composition for urban heat island intensity in Addis Ababa City using Landsat data (1986-2016)

Dmslb Dissanayake, Takehiro Morimoto, Yuji Murayama, Manjula Ranagalage

T31-3-3 Ground Disasters Visual Representation Based on Multi-Field Geospatial Infographics Spectra in Mining Area Jin Zhang

T31-3-4 Multiscale assessment of northern forest characteristics based on ultra-high resolution data Andrey A. Medvedev, Arseny V. Kudikov, Natalia O. Telnova, Olga V. Tutubalina, Elena I. Golubeva, Mihail V. Zimin

16:40-18:00 T34/35-5 Development and practices of crowdsourced geospatial information · · · Conference Room 1 (Plaza Heisei)

Chair: Toshikazu Seto (The University of Tokyo)

T34/35-5-1 Action, Emotion, Opinion – A Taxonomy of Human Reactions Expressed in Location-Based Social Media

Eva Hauthal, Dirk Burghardt

T34/35-5-2 Feedbacks on VGI in-situ campaign for updating LULC data Laurence Jolivet, Ana-Maria Olteanu-Raimond, Marie-Dominique Van Damme, Marie Gombert, Simon Fauret, Thierry Saffroy

134/35-5-3 The Development of Open Source Based Citizen Collaboration Applications for Infrastructure Management: My City Report

Toshikazu Seto, Yoshihide Sekimoto, Hiroshi Omata, Hiroya Maeda, Takehiro Kashiyama, Shusaku Higashi, Masato Fujii, Haruyuki Seki

16:40-18:00 T39-2 Theoretical Cartography 2Innovation Hall (Miraikan)

Chair: Jim Thatcher (University of Washington Tacoma)

Distance Matters: a more than euclidean approach to visualizing gerrymandering Austin Jennings, Jim Thatcher

A Choropleth Map Classification Scheme with Control of Robustness for Uncertain Geographical Attributes

Wangshu Mu, Daoqin Tong

T39-2-3 Automatic Geological Map Generalization for special geobody — A Case Study on Dyke Wenjing Li, Siyi Li, Hongguo Jia

Wednesday, July 17

Plaza Heisei *name···presenter

16:40-18:00 T42-4 Geospatial big data visualization and Data science ··· Conference Room 3 (Plaza Heisei)

Chair: Ryo Inoue (Tohoku University)

T42-4-1 Towards Spatial Data Science: Bridging the Gap between GIS, Cartography and Data Science

T42-4-2 comprehensive workflow for automating thematic map geovisualization from univariate big geospatial point data

Larissa Pillay, Gertrud Schaab, Serena Coetzee, Victoria Rautenbach

T42-4-3 Advanced Cartographic Techniques for Making Sense of Big Dynamic Data Alexandre Sorokine, Steven Fernandez

T42-4-4 Ethics of Location-Based Data in Crisis Situations Alan M Maceachren

International Cartographic Conference

ICC - 2 0 1 9

International Cartographic Conference

ICC • 2 0 1 9

Wednesday, July 17

Miraikan
*name···presenter

Poster

P2-01 Geospatial Information Authority of Japan's (GSI's) support for geography education Takaki (Okatani, Hiroski Tanaka, Yuki Kurisu, Hideboshi Nakajima, Reisuke Atsusuta P2-02 Work in Taam – Improve your GIS Skills. Effectiveness of project work in teaching GIS for foreign students Krisztina Irâs, José Jesus Reyes Nunez P2-03 Geostatistical mappling of land prices in Taiwan Case: an empirical comparison of ordinary kriging Cheng-Ya Chang Cheng-Ya Chang Cheng-Ya Chang P2-04 Estimation of building shape by block size Masalnic Taima, Yasushi Asami, Kimihiro Hino P2-05 Spatiotemporal Analysis of Carpooling Data Matyas Gede, Lola Varga P2-05 Evaluating transport time in emergency medical service via GIS: an observational study of Tokyo Tianqi Xa, Shuzhe Huang, Xuan Song, Xiaoya Song, Ruochen SI, Ryosuke Shibasaki, Kyoung-Sook Kim Viguital Terrain Representation Methods and Red Relief Image Map, A New Visualization Approach Tatsuro Chibe, Shin-Ichi Kaneta, Makoto Ohashi P2-08 Improvement suggestions for problems of hazard map from the viewpoint of color scheme Endo Ryo, Nakano Takayuki P2-09 Implementation of Pedestrian Path Navigation Algorithm Based on "We-Map" Platform Jain Zhang, Haowen Yan P2-10 Potential of Digital Elevation Topographic Maps reveal the history of the region: comparing Those Maps with Marsh data in the early Mieji Period Masatoshi Ideto, Yuki Kurisu, Hideyuki Tolshigawa P2-11 The Magnificent Pilgirmage of Borobudur Dirga Imam Gozali Sumaniri, Muhammad Raihan, Pindi Setiawan, Agung Budi Harto P2-12 Methods and algorithms for creation of structural schemes of rivers Ivan Evgenyevich Fokin, Sergey Anatolyevich Krylov P2-13 A precise location navigation map visualization method for landmark guidance Wang Hai Ying, Yan haowen P2-14 Consideration of topographic expression for Geopark maps - Case study of the North Ibaraki Geopark Mamoru Koarai, Rika Imaizumi P2-15 A New Method for Extracting Elevation Information of River System from Contours Guitarg He, Minshi Liu P2-16 Satellite Stereo Image Pr	 1 03101	Jupiter (miraikari)
students Krisztina Irás, José Jesús Reyes Nunez P2-03 Geostatistical mapping of land prices in Taiwan Case: an empirical comparison of ordinary kriging Cheng-1/a Chang P2-04 Estimation of building shape by block size Masahiro Taima, Yasushi Asami, Kimihiro Hino P2-05 Spatiotemporal Analysis of Carpooling Data Matyas Gede, Lola Varga P2-06 Evaluating transport time in emergency medical service via GIS: an observational study of Tokyo Tiangi Xia, Shuzhe Huang, Xuan Song, Xiaoya Song, Ruochen Si, Ryosuke Shibasaki, Kyoung-Sook Kim P2-07 Digital Terrain Representation Methods and Red Relief Image Map, A New Visualization Approach Tatsuro Chiba, Shin-Ichi Kaneta, Makoto Ohashi P2-08 Improvement suggestions for problems of hazard map from the viewpoint of color scheme Endo Ryo, Nakano Takayuki P2-09 Implementation of Pedestrian Path Navigation Algorithm Based on "We-Map" Platform Jian Zhang, Haowen Yan P2-10 Potential of Digital Elevation Topographic Maps reveal the history of the region: comparing Those Maps with Marsh data in the early Meiji Period Masatoshi Ideto, Yuki Kurisu, Hideyuki Toishigawa P2-11 P2-11 Path Magnificent Pilgrimage of Borobudur Dirga Imam Gozali Sumantri, Muhammad Raihan, Pindi Setiawan, Agung Budi Harto P2-12 Methods and algorithms for creation of structural schemes of rivers Ivan Evgenyevich Fokin, Sergey Anatolyevich Krylov P2-13 A precise location navigation map visualization method for landmark guidance Wang Hai Ying, Yan haowen P2-14 Consideration of topographic expression for Geopark maps - Case study of the North Ibaraki Geopark Mamoru Koaral, Rika Imaizumi P2-15 A New Method for Extracting Elevation Information of River System from Contours Guidang He, Minshi Liu P2-16 Satellite Stereo Image Processing for 3D Topographic Mapping Jaehong Oh, Changno Lee P2-17 Landform mapping of Okinoshima Island and sea bed of Munakata city Takahito Kuroki P2-18 Jusing a free colour vision simulator to improve the accessibility of orienteering maps Rebecca Schulya, Dav	P2-01	
kriging Cheng-Ya Chang P2-04 Estimation of building shape by block size Masahiro Taima, Yasushi Asami, Kimihiro Hino P2-05 Spatiotemporal Analysis of Carpooling Data Matyas Gede, Lola Varga P2-06 Evaluating transport time in emergency medical service via GIS: an observational study of Tokyo Tianqi Xia, Shuzhe Huang, Xuan Song, Xiaoya Song, Ruochen Si, Ryosuke Shibasaki, Kyoung-Sook Kim P2-07 Digital Terrain Representation Methods and Red Relief Image Map, A New Visualization Approach Tatsuro Chiba, Shin-Ichi Kaneta, Makoto Ohashi P2-08 Improvement suggestions for problems of hazard map from the viewpoint of color scheme Endo Ryo, Nakano Takayuki P2-09 Implementation of Pedestrian Path Navigation Algorithm Based on "We-Map" Platform Jian Zhang, Haowen Yan P2-10 Potential of Digital Elevation Topographic Maps reveal the history of the region: comparing Those Maps with Marsh data in the early Meiji Period Masatoshi Ideot, Vuki Kurisu, Hideyuki Toishigawa P2-11 The Magnificent Pilgrimage of Borobudur Dirga Imam Gozali Sumantri, Muhammad Raihan, Pindi Setiawan, Agung Budi Harto P2-12 Methods and algorithms for creation of structural schemes of rivers Ivan Evgenyevich Fokin, Sergey Anatolyevich Krylov P2-13 A precise location navigation map visualization method for landmark guidance Wang Hai Ying, Yan haowen P2-14 Consideration of topographic expression for Geopark maps - Case study of the North Ibaraki Geopark Mamoru Koarai, Rika Imaizumi P2-15 A New Method for Extracting Elevation Information of River System from Contours Guidang He, Minshi Liu P2-16 Satellite Stereo Image Processing for 3D Topographic Mapping Jaehong Oh, Changno Lee P2-17 Landform mapping of Okinoshima island and sea bed of Munakata city Takahito Kuroki P2-18 Satellite Stereo Image Processing for 3D Topographic Mapping Jaehong Oh, Changno Lee P2-19 Measuring distance through topographic models Roberto De Figueiredo Ribeiro P2-20 Usability problems and literacy of online maps Shin Murakoshi, Kenta Mitsushita P2-21 Making post-glac	P2-02	students
Masahiro Taima, Yasushi Asami, Kimihiro Hino P2-05 Spatiotemporal Analysis of Carpooling Data Matiya's Gede, Lola Varga P2-06 Evaluating transport time in emergency medical service via GIS: an observational study of Tokyo Tanagi, Xia, Shuzhe Huang, Xuan Song, Xiaoya Song, Ruochen Si, Ryosuke Shibasaki, Kyoung-Sook Kim P2-07 Digital Terrain Representation Methods and Red Relief Image Map, A New Visualization Approach Tatsuro Chiba, Shin-Ichi Kaneta, Makoto Ohashi P2-08 Improvement suggestions for problems of hazard map from the viewpoint of color scheme Endo Ryo, Nakano Takayuki P2-09 Implementation of Pedestrian Path Navigation Algorithm Based on "We-Map" Platform Jian Zhang, Haowen Yan P2-10 Potential of Digital Elevation Topographic Maps reveal the history of the region: comparing Those Maps with Marsh data in the early Meiji Period Masatoshi Ideto, Yuki Kurisu, Hideyuki Toishigawa P2-11 The Magnificent Pilgrimage of Borobudur Dirga Imam Gozall Sumantri, Muhammad Raihan, Pindi Setiawan, Agung Budi Harto P2-12 Methods and algorithms for creation of structural schemes of rivers Ivan Evgenyevich Fokin, Sergey Anatolyevich Krylov P2-13 A precise location navigation map visualization method for landmark guidance Wang Hai Ying, Yan haowen P2-14 Consideration of topographic expression for Geopark maps - Case study of the North Ibaraki Geopark Mamoru Koarai, Rika Imaizumi P2-15 A New Method for Extracting Elevation Information of River System from Contours Guifang He, Minshi Liu P2-16 Satellite Stereo Image Processing for 3D Topographic Mapping Jaehong Oh, Changno Lee P2-17 Landform mapping of Okinoshima island and sea bed of Munakata city Takahito Kuroki P2-18 Using a free colour vision simulator to improve the accessibility of orienteering maps Rebecca Schulga, David Forrest, Trevor Hoey P2-19 Messuring distance through topographic models Roberto De Figueiredo Ribeiro P2-20 Usability problems and literacy of online maps Shin Murakoshi, Kenta Mitsushita P2-21 Study on the Behaviors of Inbound Tourists based on Geota	P2-03	kriging
Mátyás Gede, Lola Várga P2-06 Evaluating transport time in emergency medical service via GIS: an observational study of Tokyo Tiangl Xia, Shuzhe Huang, Xuan Song, Xiaoya Song, Ruochen Si, Ryosuke Shibasaki, Kyoung-Sook Kim P2-07 Digital Terrain Representation Methods and Red Relief Image Map, A New Visualization Approach Tatsuro Chiba, Shin-Ichi Kaneta, Makoto Ohashi P2-09 Improvement suggestions for problems of hazard map from the viewpoint of color scheme Endo Ryo, Nakano Takayuki P2-09 Implementation of Pedestrian Path Navigation Algorithm Based on "We-Map" Platform Jian Zhang, Haowen Yan P2-10 Potential of Digital Elevation Topographic Maps reveal the history of the region: comparing Those Maps with Marsh data in the early Meiji Period Masatoshi Ideto, Yuki Kurisu, Hideyuki Toishigawa P2-11 The Magnificent Pilgrimage of Borobudur Dirga Imam Gozali Sumantri, Muhamman Raihan, Pindi Setiawan, Agung Budi Harto P2-12 Methods and algorithms for creation of structural schemes of rivers Ivan Evgenyevich Fokin, Sergey Anatolyevich Krylov P2-13 A precise location navigation map visualization method for landmark guidance Wang Hai Ying, Yan haowen P2-14 Consideration of topographic expression for Geopark maps - Case study of the North Ibaraki Geopark Mamoru Koarai, Rika Imaizumi P2-15 A New Method for Extracting Elevation Information of River System from Contours Guifang He, Minshi Liu P2-16 Satellite Stereo Image Processing for 3D Topographic Mapping Jaehong Oh, Changno Lee P2-17 Landform mapping of Okinoshima island and sea bed of Munakata city Takahito Kuroki P2-18 Using a free colour vision simulator to improve the accessibility of orienteering maps Rebecca Schulga, David Forrest, Trevor Hoey P2-19 Measuring distance through topographic models Roberto De Figueiredo Ribeiro P2-20 Usability problems and literacy of online maps Shin Murakoshi, Kenta Mitsushhia P2-21 Making post-glacial uplift visible: A model based on Geotagged Photo Metadata Hu Ru Shen, Hao Wen Yan, Qin Ke Sun, Xiao Jun Li P2-22 Maki	P2-04	
Tianqi Xia, Shuzhe Huang, Xuan Song, Xiaoya Song, Ruochen Si, Ryosuke Shibasaki, Kyoung-Sook Kim P207 Digital Terrain Representation Methods and Red Relief Image Map, A New Visualization Approach Tatsuro Chiba, Shin-Ichi Kaneta, Makoto Ohashi P208 Improvement suggestions for problems of hazard map from the viewpoint of color scheme Endo Ryo, Nakano Takayuki P209 Implementation of Pedestrian Path Navigation Algorithm Based on "We-Map" Platform Jian Zhang, Haowen Yan P2-10 Potential of Digital Elevation Topographic Maps reveal the history of the region: comparing Those Maps with Marsh data in the early Meiji Period Masatoshi Idelo, Yuki Kurisu, Hideyuki Toishigawa P2-11 The Magnificent Pligrimage of Borobudur Dirga Imam Gozali Sumantri, Muhammad Raihan, Pindi Setiawan, Agung Budi Harto P2-12 Methods and algorithms for creation of structural schemes of rivers Ivan Evgenyevich Fokin, Sergey Anatolyevich Krylov P2-13 A precise location navigation map visualization method for landmark guidance Wang Hai Ying, Yan haowen P2-14 Consideration of topographic expression for Geopark maps - Case study of the North Ibaraki Geopark Mamoru Koaral, Rika Imaizumi P2-15 A New Method for Extracting Elevation Information of River System from Contours Guifang He, Minshi Liu P2-16 Satellite Stereo Image Processing for 3D Topographic Mapping Jaehong Oh, Changno Lee P2-17 Landform mapping of Okinoshima island and sea bed of Munakata city Takahito Kuroki P2-18 Using a free colour vision simulator to improve the accessibility of orienteering maps Rebecca Schulga, David Forrest, Trevor Hoey P2-19 Measuring distance through topographic models Roberto De Figueiredo Ribeiro P2-20 Usability problems and literacy of online maps Shin Murakoshi, Kenita Mitsushita P2-21 Making post-glacial uplift visible: A model based on Geotagged Photo Metadata Ru Ru Shen, Hao Wen Yan, Qin Ke Sun, Xiao Jun Li P2-22 Making post-glacial uplift visible: A model based high-resolution animation of shore displacement Viljami Perheentupa, Ville Mäkinen,	P2-05	
Tatsuro Chiba, Shin-Ichi Kaneta, Makoto Ohashi P2-08 Improvement suggestions for problems of hazard map from the viewpoint of color scheme Endo Ryo, Nakano Takayuki P2-09 Implementation of Pedestrian Path Navigation Algorithm Based on "We-Map" Platform Jian Zhang, Haowen Yan P2-10 Potential of Digital Elevation Topographic Maps reveal the history of the region: comparing Those Maps with Marsh data in the early Melji Period Masatoshi Ideto, Yuki Kurisu, Hideyuki Toishigawa P2-11 The Magnificent Pilgrimage of Borobudur Dirga Imam Gozali Sumantri, Muhammad Raihan, Pindi Setiawan, Agung Budi Harto P2-12 Methods and algorithms for creation of structural schemes of rivers Ivan Evgenyevich Fokin, Sergey Anatolyevich Krylov P2-13 A precise location navigation map visualization method for landmark guidance Wang Hai Ying, Yan haowen P2-14 Consideration of topographic expression for Geopark maps - Case study of the North Ibaraki Geopark Mamoru Koarai, Rika Imaizumi P2-15 A New Method for Extracting Elevation Information of River System from Contours Guifang He, Minshi Liu P2-16 Satellite Stereo Image Processing for 3D Topographic Mapping Jaehong Oh, Changno Lee P2-17 Landform mapping of Okinoshima island and sea bed of Munakata city Takahito Kuroki P2-18 Using a free colour vision simulator to improve the accessibility of orienteering maps Rebecca Schulga, David Forrest, Trevor Hoey P2-19 Measuring distance through topographic models Roberto De Figueiredo Ribeiro P2-20 Usability problems and literacy of online maps Shin Murakoshi, Kenta Mitsushita P2-21 Study on the Behaviors of Inbound Tourists based on Geotagged Photo Metadata Ru Ru Shen, Hao Wen Yan, Qin Ke Sun, Xiao Jun Li P2-22 Making post-glacial uplift visible: A model based high-resolution animation of shore displacement Villami Perheentupa, Ville Mäkinen, Juha Oksanen	P2-06	<u>Tianqi Xia</u> , Shuzhe Huang, Xuan Song, Xiaoya Song, Ruochen Si, Ryosuke Shibasaki,
Endo Ryo, Nakano Takayuki P2-09 Implementation of Pedestrian Path Navigation Algorithm Based on "We-Map" Platform Jian Zhang, Haowen Yan Potential of Digital Elevation Topographic Maps reveal the history of the region: comparing Those Maps with Marsh data in the early Meiji Period Masatoshi Ideto, Yuki Kurisu, Hideyuki Toishigawa P2-11 The Magnificent Pilgrimage of Borobudur Dirga Imam Gozali Sumantri, Muhammad Raihan, Pindi Setiawan, Agung Budi Harto P2-12 Methods and algorithms for creation of structural schemes of rivers Ivan Evgenyevich Fokin, Sergey Anatolyevich Krylov P2-13 A precise location navigation map visualization method for landmark guidance Wang Hai Ying, Yan haowen P2-14 Consideration of topographic expression for Geopark maps - Case study of the North Ibaraki Geopark Mamoru Koarai, Rika Imaizumi P2-15 A New Method for Extracting Elevation Information of River System from Contours Guifang He, Minshi Liu P2-16 Satellite Stereo Image Processing for 3D Topographic Mapping Jaehong Oh, Changno Lee P2-17 Landform mapping of Okinoshima island and sea bed of Munakata city Takahito Kuroki P2-18 Using a free colour vision simulator to improve the accessibility of orienteering maps Rebecca Schulga, David Forrest, Trevor Hoey P2-19 Measuring distance through topographic models Roberto De Figueiredo Ribeiro P2-20 Usability problems and literacy of online maps Shin Murakoshi, Kenta Mitsushita P2-21 Study on the Behaviors of Inbound Tourists based on Geotagged Photo Metadata Ru Ru Shen, Hao Wen Yan, Clin Ke Sun, Xiao Jun Li P2-22 Making post-glacial uplift visible: A model based high-resolution animation of shore displacement Villami Perheentupa. Ville Mäkinen, Juha Oksanen	P2-07	
P2-10 Potential of Digital Elevation Topographic Maps reveal the history of the region: comparing Those Maps with Marsh data in the early Meiji Period Masatoshi Ideto, Yuki Kurisu, Hideyuki Toishigawa P2-11 The Magnificent Pilgrimage of Borobudur Dirga Imam Gozali Sumantri, Muhammad Raihan, Pindi Setiawan, Agung Budi Harto P2-12 Methods and algorithms for creation of structural schemes of rivers Ivan Evgenyevich Fokin, Sergey Anatolyevich Krylov P2-13 A precise location navigation map visualization method for landmark guidance Wang Hai Ying, Yan haowen P2-14 Consideration of topographic expression for Geopark maps - Case study of the North Ibaraki Geopark Mamoru Koarai, Rika Imaizumi P2-15 A New Method for Extracting Elevation Information of River System from Contours Quifang He, Minshi Liu P2-16 Satellite Stereo Image Processing for 3D Topographic Mapping Jaehong Oh, Changno Lee P2-17 Landform mapping of Okinoshima island and sea bed of Munakata city Takahito Kuroki P2-18 Using a free colour vision simulator to improve the accessibility of orienteering maps Rebecca Schulga, David Forrest, Trevor Hoey P2-19 Measuring distance through topographic models Roberto De Figueiredo Ribeiro P2-20 Usability problems and literacy of online maps Shin Murakoshi, Kenta Mitsushita P2-21 Study on the Behaviors of Inbound Tourists based on Geotagged Photo Metadata Ru Ru Shen, Hao Wen Yan, Qin Ke Sun, Xiao Jun Li P2-22 Making post-glacial uplift visible: A model based high-resolution animation of shore displacement Viljami Perheentupa, Ville Mākinen, Juha Oksanen	P2-08	
Those Maps with Marsh data in the early Meiji Period Masatoshi Ideto, Yuki Kurisu, Hideyuki Toishigawa P2-11 The Magnificent Pilgrimage of Borobudur Dirga Imam Gozali Sumantri, Muhammad Raihan, Pindi Setiawan, Agung Budi Harto P2-12 Methods and algorithms for creation of structural schemes of rivers Ivan Evgenyevich Fokin, Sergey Anatolyevich Krylov P2-13 A precise location navigation map visualization method for landmark guidance Wang Hai Ying, Yan haowen P2-14 Consideration of topographic expression for Geopark maps - Case study of the North Ibaraki Geopark Mamoru Koarai, Rika Imaizumi P2-15 A New Method for Extracting Elevation Information of River System from Contours Guifang He, Minshi Liu P2-16 Satellite Stereo Image Processing for 3D Topographic Mapping Jaehong Oh, Changno Lee P2-17 Landform mapping of Okinoshima island and sea bed of Munakata city Takahito Kuroki P2-18 Using a free colour vision simulator to improve the accessibility of orienteering maps Rebecca Schulga, David Forrest, Trevor Hoey P2-19 Measuring distance through topographic models Roberto De Figueiredo Ribeiro P2-20 Usability problems and literacy of online maps Shin Murakoshi, Kenta Mitsushita P2-21 Study on the Behaviors of Inbound Tourists based on Geotagged Photo Metadata Ru Ru Shen, Hao Wen Yan, Qin Ke Sun, Xiao Jun Li P2-22 Making post-glacial uplift visible: A model based high-resolution animation of shore displacement Viljami Perheentupa, Ville Mäkinen, Juha Oksanen P2-23 UAV Based Agricultural Crop Canopy Mapping for Crop Field Monitoring	P2-09	
Dirga Imam Gozali Sumantri, Muhammad Raihan, Pindi Setiawan, Agung Budi Harto P2-12 Methods and algorithms for creation of structural schemes of rivers wan Evgenyevich Fokin, Sergey Anatolyevich Krylov P2-13 A precise location navigation map visualization method for landmark guidance Wang Hai Ying, Yan haowen P2-14 Consideration of topographic expression for Geopark maps - Case study of the North Ibaraki Geopark Mamoru Koarai, Rika Imaizumi P2-15 A New Method for Extracting Elevation Information of River System from Contours Guifang He, Minshi Liu P2-16 Satellite Stereo Image Processing for 3D Topographic Mapping Jaehong Oh, Changno Lee P2-17 Landform mapping of Okinoshima island and sea bed of Munakata city Takahito Kuroki P2-18 Using a free colour vision simulator to improve the accessibility of orienteering maps Rebecca Schulga, David Forrest, Trevor Hoey P2-19 Measuring distance through topographic models Roberto De Figueiredo Ribeiro P2-20 Usability problems and literacy of online maps Shin Murakoshi, Kenta Mitsushita P2-21 Study on the Behaviors of Inbound Tourists based on Geotagged Photo Metadata Ru Ru Shen, Hao Wen Yan, Qin Ke Sun, Xiao Jun Li P2-22 Making post-glacial uplift visible: A model based high-resolution animation of shore displacement Viljami Perheentupa, Ville Mäkinen, Juha Oksanen P2-23 UAV Based Agricultural Crop Canopy Mapping for Crop Field Monitoring	P2-10	Those Maps with Marsh data in the early Meiji Period
Nan Evgenyevich Fokin, Sergey Anatolyevich Krylov P2-13 A precise location navigation map visualization method for landmark guidance Wang Hai Ying, Yan haowen P2-14 Consideration of topographic expression for Geopark maps - Case study of the North Ibaraki Geopark Mamoru Koarai, Rika Imaizumi P2-15 A New Method for Extracting Elevation Information of River System from Contours Guifang He, Minshi Liu P2-16 Satellite Stereo Image Processing for 3D Topographic Mapping Jaehong Oh, Changno Lee P2-17 Landform mapping of Okinoshima island and sea bed of Munakata city Takahito Kuroki P2-18 Using a free colour vision simulator to improve the accessibility of orienteering maps Rebecca Schulga, David Forrest, Trevor Hoey P2-19 Measuring distance through topographic models Roberto De Figueiredo Ribeiro P2-20 Usability problems and literacy of online maps Shin Murakoshi, Kenta Mitsushita P2-21 Study on the Behaviors of Inbound Tourists based on Geotagged Photo Metadata Ru Ru Shen, Hao Wen Yan, Qin Ke Sun, Xiao Jun Li P2-22 Making post-glacial uplift visible: A model based high-resolution animation of shore displacement Viljami Perheentupa, Ville Mäkinen, Juha Oksanen P2-23 UAV Based Agricultural Crop Canopy Mapping for Crop Field Monitoring	P2-11	
Wang Hai Ying, Yan haowen P2-14 Consideration of topographic expression for Geopark maps - Case study of the North Ibaraki Geopark Mamoru Koarai, Rika Imaizumi P2-15 A New Method for Extracting Elevation Information of River System from Contours Guifang He, Minshi Liu P2-16 Satellite Stereo Image Processing for 3D Topographic Mapping Jaehong Oh, Changno Lee P2-17 Landform mapping of Okinoshima island and sea bed of Munakata city Takahito Kuroki P2-18 Using a free colour vision simulator to improve the accessibility of orienteering maps Rebecca Schulga, David Forrest, Trevor Hoey P2-19 Measuring distance through topographic models Roberto De Figueiredo Ribeiro P2-20 Usability problems and literacy of online maps Shin Murakoshi, Kenta Mitsushita P2-21 Study on the Behaviors of Inbound Tourists based on Geotagged Photo Metadata Ru Ru Shen, Hao Wen Yan, Qin Ke Sun, Xiao Jun Li P2-22 Making post-glacial uplift visible: A model based high-resolution animation of shore displacement Viljami Perheentupa, Ville Mäkinen, Juha Oksanen P2-23 UAV Based Agricultural Crop Canopy Mapping for Crop Field Monitoring	P2-12	
Geopark Mamoru Koarai, Rika Imaizumi P2-15 A New Method for Extracting Elevation Information of River System from Contours Guifang He, Minshi Liu P2-16 Satellite Stereo Image Processing for 3D Topographic Mapping Jaehong Oh, Changno Lee P2-17 Landform mapping of Okinoshima island and sea bed of Munakata city Takahito Kuroki P2-18 Using a free colour vision simulator to improve the accessibility of orienteering maps Rebecca Schulga, David Forrest, Trevor Hoey P2-19 Measuring distance through topographic models Roberto De Figueiredo Ribeiro P2-20 Usability problems and literacy of online maps Shin Murakoshi, Kenta Mitsushita P2-21 Study on the Behaviors of Inbound Tourists based on Geotagged Photo Metadata Ru Ru Shen, Hao Wen Yan, Qin Ke Sun, Xiao Jun Li P2-22 Making post-glacial uplift visible: A model based high-resolution animation of shore displacement Viljami Perheentupa, Ville Mäkinen, Juha Oksanen P2-23 UAV Based Agricultural Crop Canopy Mapping for Crop Field Monitoring	P2-13	
Guifang He, Minshi Liu P2-16 Satellite Stereo Image Processing for 3D Topographic Mapping Jaehong Oh, Changno Lee P2-17 Landform mapping of Okinoshima island and sea bed of Munakata city Takahito Kuroki P2-18 Using a free colour vision simulator to improve the accessibility of orienteering maps Rebecca Schulga, David Forrest, Trevor Hoey P2-19 Measuring distance through topographic models Roberto De Figueiredo Ribeiro P2-20 Usability problems and literacy of online maps Shin Murakoshi, Kenta Mitsushita P2-21 Study on the Behaviors of Inbound Tourists based on Geotagged Photo Metadata Ru Ru Shen, Hao Wen Yan, Qin Ke Sun, Xiao Jun Li P2-22 Making post-glacial uplift visible: A model based high-resolution animation of shore displacement Viljami Perheentupa, Ville Mäkinen, Juha Oksanen P2-23 UAV Based Agricultural Crop Canopy Mapping for Crop Field Monitoring	P2-14	Geopark
Jaehong Oh, Changno Lee P2-17 Landform mapping of Okinoshima island and sea bed of Munakata city Takahito Kuroki P2-18 Using a free colour vision simulator to improve the accessibility of orienteering maps Rebecca Schulga, David Forrest, Trevor Hoey P2-19 Measuring distance through topographic models Roberto De Figueiredo Ribeiro P2-20 Usability problems and literacy of online maps Shin Murakoshi, Kenta Mitsushita P2-21 Study on the Behaviors of Inbound Tourists based on Geotagged Photo Metadata Ru Ru Shen, Hao Wen Yan, Qin Ke Sun, Xiao Jun Li P2-22 Making post-glacial uplift visible: A model based high-resolution animation of shore displacement Viljami Perheentupa, Ville Mäkinen, Juha Oksanen P2-23 UAV Based Agricultural Crop Canopy Mapping for Crop Field Monitoring	P2-15	A New Method for Extracting Elevation Information of River System from Contours Guifang He, Minshi Liu
Takahito Kuroki P2-18 Using a free colour vision simulator to improve the accessibility of orienteering maps Rebecca Schulga, David Forrest, Trevor Hoey P2-19 Measuring distance through topographic models Roberto De Figueiredo Ribeiro P2-20 Usability problems and literacy of online maps Shin Murakoshi, Kenta Mitsushita P2-21 Study on the Behaviors of Inbound Tourists based on Geotagged Photo Metadata Ru Ru Shen, Hao Wen Yan, Qin Ke Sun, Xiao Jun Li P2-22 Making post-glacial uplift visible: A model based high-resolution animation of shore displacement Viljami Perheentupa, Ville Mäkinen, Juha Oksanen P2-23 UAV Based Agricultural Crop Canopy Mapping for Crop Field Monitoring	P2-16	
P2-19 Measuring distance through topographic models Roberto De Figueiredo Ribeiro P2-20 Usability problems and literacy of online maps Shin Murakoshi, Kenta Mitsushita P2-21 Study on the Behaviors of Inbound Tourists based on Geotagged Photo Metadata Ru Ru Shen, Hao Wen Yan, Qin Ke Sun, Xiao Jun Li P2-22 Making post-glacial uplift visible: A model based high-resolution animation of shore displacement Viljami Perheentupa, Ville Mäkinen, Juha Oksanen P2-23 UAV Based Agricultural Crop Canopy Mapping for Crop Field Monitoring	P2-17	
P2-20 Usability problems and literacy of online maps Shin Murakoshi, Kenta Mitsushita P2-21 Study on the Behaviors of Inbound Tourists based on Geotagged Photo Metadata Ru Ru Shen, Hao Wen Yan, Qin Ke Sun, Xiao Jun Li P2-22 Making post-glacial uplift visible: A model based high-resolution animation of shore displacement Viljami Perheentupa, Ville Mäkinen, Juha Oksanen P2-23 UAV Based Agricultural Crop Canopy Mapping for Crop Field Monitoring	P2-18	
Shin Murakoshi, Kenta Mitsushita P2-21 Study on the Behaviors of Inbound Tourists based on Geotagged Photo Metadata Ru Ru Shen, Hao Wen Yan, Qin Ke Sun, Xiao Jun Li P2-22 Making post-glacial uplift visible: A model based high-resolution animation of shore displacement Viljami Perheentupa, Ville Mäkinen, Juha Oksanen P2-23 UAV Based Agricultural Crop Canopy Mapping for Crop Field Monitoring	P2-19	
Ru Ru Shen, Hao Wen Yan, Qin Ke Sun, Xiao Jun Li P2-22 Making post-glacial uplift visible: A model based high-resolution animation of shore displacement Viljami Perheentupa, Ville Mäkinen, Juha Oksanen P2-23 UAV Based Agricultural Crop Canopy Mapping for Crop Field Monitoring	P2-20	Shin Murakoshi, Kenta Mitsushita
displacement Viljami Perheentupa, Ville Mäkinen, Juha Oksanen P2-23 UAV Based Agricultural Crop Canopy Mapping for Crop Field Monitoring		Ru Ru Shen, Hao Wen Yan, Qin Ke Sun, Xiao Jun Li
	P2-22	displacement
	P2-23	

Poster Session P2 Jupiter (Miraikan)

Wednesday, July 17

Miraikan
*name···presenter

P2-24	Urban Growth: From pixel to reality
	Shyamantha Subasinghe

- P2-25 Visualization and geospatial analysis on rural areas using sub-regional statistics Takehiro Morimoto
- P2-26 Research on event perception based on geo-tagged social media data Ruoxin Zhu, Chenyu Zuo, Diao Lin
- P2-27 Interactive mapping for geographically weighted correlation in big census data
 Narumasa Tsutsumida, Joseph Percival, Daisuke Murakami, Takahiro Yoshida, Tomoki Nakaya
- P2-28 Applicability of KOMPSAT Image Data in Open Data Cube Kwangseob Kim, Kiwon Lee
- P2-29 A city in liquid modernity: a sociological perspective Edyta Baranska

Miraikan
*name···presenter

3:30-10:20		ngeliki Tsorlini (Aristotle University of Thessaloniki)
	T03-1-1	Fast georeferencing/geocoding tool for old maps with large distortions Mátyás Gede
	T03-1-2	Research on Geographical Positioning of Ancient Map Lili Jiang
3:30-10:20		Cartographic topics for the classroom · · · · · · · Venus (Miraikan) avid Fairbairn (Chair, ICA Commission on Education & Training, UK)
	T07-5-1	Developing Interactive Map Apps for an Exhibition on the Topic 'Fremdsein': a Joint Endeavour by Students and Lecturers Gertrud Schaab, Christian Stern, Jan Jedersberger, Agageldi Samedov
	T07-5-2	A New Approach to Teaching C++ Programming for Cartography Students by Means Training Programs with Emphasizing Cartography and Geodesy Vladimir Zablotskii
	T07-5-3	Cartography. A book and a MOOC Kenneth Field
	T07-5-4	Demystifying Least Square Adjustments Using Smartphones and Graphic Calculator Roberto Magayanes Recamunda
3:30-10:20		Health and emergency analysis Miraikan Hall (Miraikan) ois A Park (University of Southern California)
	T09-7-1	Identifying Heat Health Risks in the Urban Areas of Western Australia (WA) – An Enhanced Heat Vulnerability Assessment Qian Sun, Grace Yun, Ting Ling
	T09-7-2	Subnational estimates of health in low- and middle-income countries: a geospatial approach with interpolation and raster analysis <u>Lois A Park</u>
	T09-7-3	An approach for identifying and analysing reference features and spatial relations used in mountain emergency calls Mattia Bunel, Cécile Duchêne, Ana-Maria Olteanu-Raimond, Marlène Villanova-Olivier, Grégoire Bonhoure, Tiphaine Jouan
3:30-10:20		Map Design V: Paths Uranus (Miraikan) un Muehlenhaus (University of Wisconsin-Madison)
	T13-5-1	Marathon Map and its Utilization in City Tourism Xiaoyan Liu, Cheng Ye, Shuran Zhang
	T13-5-2	Indoor path visualization method based on the spatial characteristics of indoor environment Jiafeng Shi, Jie Shen, Zdeněk Stachoň, Yawei Chen
3:30-10:20		Advances in SDI research Saturn (Miraikan)
	Chair: S	erena Coetzee (University of Pretoria)
	T21-1-1	Harmonizing National Topographic Data Using an Automated Quality Validation Process Nils Erik Mesterton, Mari Talvikki Isomäki, Antti Jakobsson, Joonas Jokela
	T21-1-2	MODEL OF MANAGEMENT OF THE QUALITY OF THE GEOSPATIAL INFORMATION IN THE AEROPHOTOGRAMETRIC SERVICE OF THE AIR FORCE OF CHILE, BASED ON STANDARDS ISO TC/211 Joselyn Robledo Ceballos
	T21-1-3	Collaborative Custodianship through Collaborative Cloud Mapping: Challenges and Opportunities Serena Coetzee, Jacques Du Preez, Franz-Josef Behr, Antony K Cooper, Maritjn Odijk, Siegfried Vanlishout, Raf Buyle, Markus Jobst, Maroale Chauke, Nicolene Fourie, Peter Schmitz, Frikan Erwee
	T21-1-4	Expanding the ICA model of stakeholders in a spatial data infrastructure (SDI) Antony Kyle Cooper, Serena Coetzee, Petr Rapant, Adam Iwanik, Jan Hjelmager, Harold Moellering, Michel Huet, Kisco Sinvula

Thursday, July 18



8:30-10:20		Visualization and Analysis of Geographical Process (4) ······ Mercury (Miraikan) injula Ranagalageoque (Rajarata University of Sri Lanka)
		Detecting Cooling Effect of Landscape Composition and Configuration: An Urban Heat Island Study on Hangzhou Hao Hou, Ronald Canero Estoque
	T31-4-2	Individual level heat stress evaluation using GPS towards smart navigation system Takahiro Yoshida, Yoshiki Yamagata, Daisuke Murakami
		Visualization and Spatio-temporal Analysis of Tsunami Inundation: A Case of the Great East Japan Earthquake Yuki Iwai
		Long-term analysis of irrational water use processes based on cartographic materials and remote sensing data Andrey A. Medvedev, Natalia A. Alekseenko, Natalia O. Telnova, Alexander V. Koshkarev
9:20-10:20	T17-1 N	Maps and the Internet 1 Conference Room 1 (Plaza Heisei)
	Chair: Mic	chael T Gastner (Yale-NUS College)
	r	Pre-Pottery Neolithic age spatial planning: The typo-morphology of the first urbanisation with reference to three Akarçay Tepe plaques Şirin Gülcen Eren
		The Application Programmer Interface (API) in Modern Cartography: Development and Prospects Michael P. Peterson
	T17-1-3	go-cart.io: a web application for generating contiguous cartograms Shi Tingsheng, lan K Duncan, <u>Michael T Gastner</u>
9:20-10:20	T29-1	Space-time mapping for Digital Humanities — Conference Room 4+5 (Plaza Heisei)
	Chair: Nal	kaya Tomoki (Tohoku University)
	- F	Changes in the distribution and structure of white-collar workers' residences in Japan during the period of modernization Takashi Kirimura
	L	Space-Time Cube and Mixed Reality – New Approaches to Support Understanding Historical Landscape Changes Mathias Jahnke, Edyta Paulina Bogucka, Maria Turchenko
	T29-1-3	Space-time mapping of historical plague epidemics in modern Osaka, Japan Tomoki Nakaya, Kazumasa Hanaoka, Shohei Nagata
10:50-12:10		artography in the age of big data ·······International Conference Hall (Plaza Heisei) iji Yano (Ritsumeikan University)
		Cartography in the age of big data (Invited talk) James Cheshire (UCL)
10:50-12:10		Cartographic Heritage 2: Map Libraries Mars (Miraikan) tyás Gede (ELTE Eötvös Loránd University, Budapest, Hungary)
	i	Unlocking the Geospatial Past with Deep Learning – Establishing a Hub for Historical Map Data in Switzerland Magnus Heitzler, Lorenz Hurni
		Accessibility evaluation of topographic maps in the National Library of Poland Marta Kuzma, Albina Moscicka
	i	Documenting, organizing and demonstrating the cartographic wealth of a library, through an information system, to the public Angeliki Tsorlini
10:50-12:10		Educational approaches for cartography Venus (Miraikan) rjan Ormeling (University of Amsterdam Library, Netherlands)
		Cartographic Presentation as the Central Theme for Geospatial Education Rakesh Malhotra, Terry Mcneill, Carrie Francis, Timothy Mulrooney
	(Teaching of geographical space relations for cartography - Academic Outdoor Station in Poznan (Poland) Beata Medyńska-Gulij, Maciej Smaczynski, Dariusz Lorek, Łukasz Halik, Łukasz Wielebski, Tymoteusz Horbinski, Paweł Cybulski
	'	Tymotousz Horbinski, i awei Cybuiski

T07-6-3 New patterns for geography field practice education based on location services Ling Zhang, Qian Jia, Shaojun Liu, Ling Ruan, Yi Long

Miraikan
Plaza Heisei
*name···presenter

	T07-6-4	A preliminary study of geographical names research: Review of cartography education & research in Indonesia Ari Cahyono , Hartono, Bowo Susilo, Niken Wirasanti
10:50-12:10		Geosimulation, Spatial data assessment and handling · · · · · Miraikan Hall (Miraikan) in Jiang (University of Gävle)
	T09-8-1	Using building types and demographic data to improve our understanding and use of urban
		sprawl simulation Mojtaba Eslahi, Rani El Meouche, Anne Ruas
	T09-8-2	Geospatial and Simulation a Point of Convergence
	T00 0 0	Christopher Victor Budas
	109-6-3	Spatial data quality in multi-criterial analysis for decision making process Vaclav Talhofer, Šárka Hošková-Mayerová
		Calculate Accurate 3D Cost Distance Efficiently Yaqian Chen, Jiangfeng She, Xingong Li
10:50-12:10		Map Design VI: Production Uranus (Miraikan)
		enneth Field (Esri inc)
	T13-6-1	Miura-ori, Basics for Designing its Folding Machines Koryo Miura
	T13-6-2	Designing the Imagery on Image Maps – How far can we take it? Christian E. Murphy
	T13-6-3	Efficiency of Cartographic production for Decision-making Christine Zanin
	T13-6-4	Developing and Evaluating Multi-Scale Map Styles: Creating a Multi-Scale Legend Mathias Gröbe, Dirk Burghardt
10:50-12:10		Maps and the Internet 2 Conference Room 1 (Plaza Heisei)
		takar Čerba (University of West Bohemia)
	117-2-1	GSI Maps - Showcase of National Geospatial Data Kaito Kamimura
	T17-2-2	A context-driven geospatial web service approach towards the design of situational awareness
		maps Sin Yi Ho, Jung Hong Hong
	T17-2-3	Roles of Ontologies in Cartography Otakar Čerba
10:50-12:10		Standards for geospatial information Saturn (Miraikan) ranz-Josef Behr (Stuttgart University of Applied Sciences)
	T21-2-1	Some Considerations to Improve the General Feature Model and General Portrayal Model in
		Gittok Morishige Ota
	T21-2-2	A Spanish Standard for defining Open Geographic Data Ana Velasco, Antonio F Rodríguez-Pascual, Celia Sevilla-Sánchez, Juan Manuel Rodríguez-Borreguero
	T21-2-3	Selected cartographic products of the Polish Geological Survey in light of the international data standards and OneGeology experience Katarzyna Jóźwik, Marcin Słodkowski, Urszula Stępień
	T21-2-4	Study on multi-source data integrating standard and 3D cartographic visualization of urban flooding based on CityGML Jiemin Zhou, Jie Shen, Lukáš Herman, Yixian Du
10:50-12:10	T26-3	User Issues in Interaction Design Conference Room 2 (Plaza Heisei)
		uciene Delazaro (Federal University of Parana)
	T26-3-1	Interacting with Maps in Virtual and Augmented Reality Bernhard Jenny, Kadek Ananta Satriadi, Yalong Yang, Christopher R. Austin, Simond Lee, Nian Chan, Maxime Cordeil, Barrett Ens
	T26-3-2	Does Interactivity increase map user's reasoning? A study with environmental map users Andre Luiz Alencar De Mendonça, Carina Coelho
	T26-3-3	Interactive & Multiscale Thematic Maps: A Preliminary Study Robert E Roth, Meghan Kelly, Nick Underwood, Nick Lally, Kristen Vincent, Carl Sack

Thursday, July 18



10:50-12:10	T30-4 GIS, Remote Sensing and Cartographic Theory, Methodology and Applications (4)
	Chair: Takashi Oguchi and Tzai-Hung Wen (Univ. Tokyo, Japan, National Taiwan Univ.)
	T30-4-1 Geomorphological mapping based on DEMs and GIS: A review Takashi Oguchi
	T30-4-2 Toward high resolution mapping of patterned ground with vegetation in Spitsbergen using a UAV Jaeyong Lee, Takashi Oguchi
	T30-4-3 Assess the impact of land use changes on erosion and sedimentation in Dak Uy reservoir Hoa Thi Viet Le, Lan Thi Huong Pham, Nguyet Minh Le
	T30-4-4 Assessing the instability of Dong Nai River in Bien Hoa District using Bank Erosion Hazard Index (BEHI) and Remote Sensing and GIS Lan Thi Huong Pham, Nguyet Minh Le, Hoa Thi Viet Le
10:50-12:10	T31-5 Visualization and Analysis of Geographical Process (5) ··· Mercury (Miraikan) Chair: Hao Hou (Hangzhou Normal University)
	T31-5-1 Validity of using of GIS, SDI, Remote Sensing and Environmental factors for site selection of zones of coffee agriculture localization suitability modeling in Maraba sector, south province of Rwanda Jean Pierre Hitimana
	T31-5-2 Regioviz: a new visualisation tool dedicated to regional comparisons Ysebaert Ronan, Guérois Marianne
	T31-5-3 Mapping votes and representing power: Spatio-temporal and multiscalar analysis of electoral results in Tunisia between 2011 and 2018. Maher Ben Rebah
	T31-5-4 Features of creating multi-time thematic animations of the Arctic environment pollution on the example of Novaya Zemlya Andrey A. Medvedev, Natalia A. Alekseenko, Maria Arsentyeva
10:50-12:10	T33-1 Rethinking Bertin Method 1 (framework) ····· Conference Room 3 (Plaza Heisei)
	Chair: Anne-Lyse Renon (University of Renne 2), EHESS (LIAS UMR8178))
	T33-1-1 Graphic design and research in social sciences: Jacques Bertin and the Laboratoire de Graphique. Anne-Lyse Renon
	T33-1-2 From Semiology of Graphics to Cultural Analytics: flaws in the mathematization of visible Anthony Masure
13:30-14:30	Keynote Presentation 3 ······International Conference Hall (Plaza Heisei) Ayako Kagawa
14:50-16:10	T03-3 Cartograpic heritage 3: Applications Mars (Miraikan) Chair: Evangelos Livieratos (Aristotle University of Thessaloniki)
	T03-3-1 From historical cartography to historical mapping: digital edition of Gaul/Raczynski topographic map of Greater Poland (1807-1812) Tomasz Panecki
	T03-3-2 3D Model of Historical VItava River Valley: Combination of Sources <u>Jiri Cajthaml</u> , Darina Kratochvilova, Tomas Janata
	T03-3-3 Transformation of the landscape of pre-industrial space in the multimedia depiction Dariusz Lorek
	T03-3-4 Automated summit spot height generation for modern topographic mapping Samantha T Arundel, Arthur Chan
14:50-16:10	T09-9 Accessibility Miraikan Hall (Miraikan)
	Chair: X.Angela Yao (University of Georgia)
	T09-9-1 A systematic evaluation of accessibility measures by the two-step floating catchment area (2SFCA) method Xiang Chen, Pengfei Jia
	T09-9-2 Network-based Visualisation of Accessibility for a Public Transport System Andreas Keler, Lukas A. Bug, Jukka M. Krisp

42

43

T09-9-3 GIS-analysis of ground transport accessibility of fire stations at regional scale Ekaterina Sergeevna Podolskaia, Dmitriy Vladimirovich Ershov, Konstantin Aleksandrovich Kovganko

Miraikan
Plaza Heisei
*name...presenter

14:50-16:10	T11-1 Near East & Islam Cartography Saturn (Miraikan)
	Chair: Şirin Gülcen Eren (Süleyman Demirel University)
	T11-1-1 Kitab-ı Bahriye (Book of Navigation), Commemoration of the Pîrî Reis and Understand His World Map of 1513. Aytac Yurukcu
	T11-1-2 Catalan Atlas of 1375 and Hormuz around 1300 Vladimir Liscak
	T11-1-3 Ancient Anatolian Grids Sirin Gülcen Eren
14:50-16:10	T16-1 Maps for the Disabled ······ Mercury (Miraikan)
	Chair: Andrey A. Medvedev (Institute of Geography, Russian Academy of Sciences)
	T16-1-1 Testing Maps for Visually Impaired People in Kurdistan Ashna Abdulrahman Kareem
	T16-1-2 Plain cartography - web maps for visually impaired and elderly people Juha Oksanen, Pyry Kettunen, Christian Koski
	T16-1-3 Toward Accessible Hazard Mapping: Tactile Risk Maps and Disaster Preparedness Harrison Carlton Cole
14:50-16:10	T17-3 Maps and the Internet 3 ······ Conference Room 1 (Plaza Heisei) Chair: Hideyuki Fujita (The University of Electro-Communications)
	T17-3-1 Web Maps for Risk Communication: Assessing Availability of Online Disaster Maps on Government Web Sites in Indonesia Kartika Puspita Sari, Hidehiko Kanegae
	T17-3-2 Multimedia Presentation of Spatial Journalistic Content Zeinab Torabi, Jan Wilkening, Juliane Cron
	T17-3-3 Visualisation and analysis of multi-resolution raster geodatasets in the cloud Lassi Allan Lehto, Jaakko Kähkönen, Juha Oksanen, Tapani Sarjakosk
	T17-3-4 Finding hotspots by location-direction-enabled photographs focusing on intersection of lines of sight
	Hideyuki Fujita, Shota Sagara, Tadashi Ohmori, Takahiko Shintani
14:50-16:10	T26-4 Use Case Domain Analyses Conference Room 2 (Plaza Heisei) Chair: Alena Vondrakova (Palacky University Olomouc)
	T26-4-1 Maps in Citizen Science: A Preliminary Analysis of their Use and User Issues Artemis Skarlatidou, Marcos Moreu
	T26-4-2 Graphic design and placement of map tools in mobile map application Tymoteusz Horbiński, Beata Medyńska-Gulij, Paweł Cybulski
	T26-4-3 Map Use in Transit Control Centers: Mapping geographic information flows Emily Domanico
	T26-4-4 Testing geovisualisations for effective environmental engineering decision-making Jess Hepburn, <u>David Fairbairn</u>
14:50-16:10	T28-1 Nautical Charting: Production and Content ··································
	Chair: Ron Furness (ICA Marine Cartography Chair)
	T28-1-1 Validation of the shoal-biased pattern of bathymetric information on nautical charts. Christos Kastrisios, Brian Calder, Giuseppe Masetti, Peter Holmberg
	T28-1-2 History of Japan's chart production in 150 years Toru Kajimura
	T28-1-3 Adding value to ENCs: Land features Shachak Pe'eri, Noel Dyer
	T28-1-4 Raster charting products in an ENC-first era Christie Ence, Shachak Pe'eri, John Nyberg
14:50-16:10	T29-2 Mapping the past ······ Conference Room 4+5 (Plaza Heisei) Chair: Akihiro Tsukamoto (Tokushima University)
	T29-2-1 Transformation of the VItava Historical Riverine Landscape within the Modern Times Jiri Krejci, Jiri Cajthaml

44

Thursday, July 18



	T29-2-2	Digital archiving the space and memory of Kyoto across space and time using GIS Naomi Kawasumi, Hirotaka Sato, Shunpei Yamamoto, Keiji Yano
	T29-2-3	Premodern City Layouts Drawn on Published Maps: A Comparative Analysis of Edo, Osaka, and Kyoto Akihiro Tsukamoto
14:50-16:10		GIS, Remote Sensing and Cartographic Theory, Methodology and Applications (5)
		akashi Oguchi and Tzai-Hung Wen (Univ. Tokyo, Japan, National Taiwan Univ.) Landslide hazard zonation assessment using GIS analysis at the coastal area of Safi (Morocco)
	T30-5-2	El Bchari Fatima, Barbara Theilen Willige, H. Ait Malek Three-dimensional desktop morphometric models for the Arctic Ocean floor Igor V. Florinsky, Sergei V. Filippov
	T30-5-3	Sea ice kinematic features in the Arctic outflow region and their associations with Arctic Northeast Passage accessibility Da Wei Gui, Xiao Ping Pang, Rui Bo Lei, Xi Zhao, Jia Wang
	T30-5-4	Comparison of Leads Mapping in the Arctic Ocean Between Landsat and MODIS Ice Surface Temperature Products Xiaoping Pang, Pei Fan, Xi Zhao, Qing Ji
14:50-16:10		Rethinking Bertin Method 2 (practice) Conference Room 3 (Plaza Heisei) irancis Harvey (Leibniz Institute for Regional Geography)
	T33-2-1	A dialectical approach to the systematic analysis of geovisual communication using Bertin's visual variables Francis Harvey
	T33-2-2	Reaffirmation of J. Bertin's Ordinal Matrix for business strategy decision—taking apart of visualized data on map and reconstruction by the Ordinal Matrix Keiichi Ishida
	T33-2-3	The design of useful graphics in Bertin's thought. A case study from the Urban Atlas of Jeddah. Mohsen Dhieb, Abdulhamid Jamil, Ahmed Moharrem
	T33-2-4	A practice of information processing by rearranging matrix of Jacques Bertin - application of diagram in environmental color workshop - Qifan Huang, Akiyo Kobayashi
14:50-16:10		Maps and Games 1
		How to Play with Maps Ross Thorn
	T41-1-2	How an augmented reality game (Pokémon GO) affected volunteer contributions to OpenStreetMap Brian Alan Johnson
	T41-1-3	Location Based Elements into Gaming Industry Tomoyasu Maruyama
16:40-18:00		Cartographic Heritage 4: The Data Behind · · · · · Mars (Miraikan) iri Cajthaml (Czech Technical University in Prague)
	T03-4-1	Description of Cartographic Heritage in Europeana Data Model Albina Kinga Moscicka, Agnieszka Zwirowicz-Rutkowska
	T03-4-2	A semi-automated workflow for processing historic aerial photography Nathan Piekielek
	T03-4-3	Visualizing and Linking Cartographic Resources across Discovery Environments Kimberly Durante, Emily Prince
	T03-4-4	GeoDataHub: Building centralised repository of authoritative cartographic and geospatial resources Igor Drecki
16:40-18:00		Dig Data and machine learning (I) Miraikan Hall (Miraikan) ei Zou (Texas A&M University)
	T09-10-1	Analysing tourism movements along the Danube river based on geotagged Flickr photography Mátyás Gede, Bálint Kádár

Miraikan
Plaza Heisei
*name...presenter

	T09-10-2	Visualizing and Mining Social Media Data for Smart Emergency Management Lei Zou
	T09-10-3	Estimating the Crowd Size of a Rally by Crowdsourcing-Geocomputation T. Edwin Chow
	T09-10-4	Research on Monitoring Location Model Based on Geo-Video Semantics Dan Hu, Wenjing Li, <u>Li Siyi</u>
16:40-18:00		Eastern Europe & The Americas
	T11-2-1	From Coast to Coast: The Mapping of the Adriatic Sea by the Joint Forces of the Austro- Hungarian and Italian Hydrographic Offices Mirela Altic
	T11-2-2	Depiction of Line Features on Folded Maps on Example of Old Maps of the Vltava River Tomas Janata, Jiri Krejci
	T11-2-3	Jewish settlement plans in Bohemia from the first half of the 18th century Jiří Drozda, Šarka Steinová, Filip Paulus
	T11-2-4	Mapping a Nation: Daniel Carter Beard's Time as a Surveyor for the Sanborn Map Company John J. Swab
16:40-18:00		Technology and Multisensory Maps
	T16-2-1	Tactile thematic maps for the territory of Russia:multivariate representation of geographic information Andrey A. Medvedev
	T16-2-2	Touchlt3D: Technology (not only) for Tactile Maps Radek Barvir, Alena Vondrakova, Jan Brus
	T16-2-3	Mobility routing optimization for physical accessibility and thermoregulation Jeffrey R Heuwinkel, Matthew T. Rice, Manzhu Yu, Kevin M. Curtin
16:40-18:00		Maps and the Internet 4 ····· Conference Room 1 (Plaza Heisei) ileen R. Buckley (Esri, Inc.)
		Functionality similarities of global web mapping services in the context of responsive map design
	T17-4-2	Tymoteusz Horbiński, Paweł Cybulski Cartographic storytelling: 150 years of Swiss Federal Population Census
	T17-4-3	Olaf König Using Internet Streamed Data for Sport Visualization Rex G Cammack, Paul Hunt
	T17-4-4	Sharing Collections of Historical Map Online Aileen R. Buckley
16:40-18:00		User Study Experimental Design Issues ······ Conference Room 2 (Plaza Heisei) rtemis Skarlatidou (University College London)
	T26-5-1	A visual approach to creating multivariate geovisualization test data Thomas Lerch, Susanne Bleisch
	T26-5-2	A review of map types used in empirical research in cartography Katarzyna Słomska
	T26-5-3	A note on the Relationship between Spatial Recognition and Behavior while Walking in the City Kaori Ito, Yusuke Sakurai, Yuri Fujita, Andrew Burgess
	T26-5-4	Design of a cartographic eye tracking-EEG user experiment Merve Keskin, Kristien Ooms, Philippe De Maeyer, Ahmet Ozgur Dogru
16:40-18:00		Web and ICT for Digital Humanities Conference Room 4+5 (Plaza Heisei) eiji Yano (Ritsumeikan University)
	T29-3-1	Defensive Architecture Mapping: a case study in the city of Curitiba, Paraná, Brasil Debora Raquel Faria, <u>Claudia Robbi Sluter</u> , Alessandro Filla Rosaneli, Silvana Philippi Camboin
	T29-3-2	Modern Archeological Mapping: Towards Immersive VR Use in Archeology Alisa A Pettitt, Sven Fuhrmann

Thursday, July 18



	T29-3-3	Mining multiple sources of historical data: The example of a standardized dataset of medieval monasteries and convents in France Adam Mertel, David Zbíral
	T29-3-4	Japanese Map Warper for Spatial Humanities: The Japanese old maps portal site Keiji Yano, Satoshi Imamura, Ryo Kamata
16:40-18:00		GIS, Remote Sensing and Cartographic Theory, Methodology and Applications (6)
		akashi Oguchi and Tzai-Hung Wen (Univ. Tokyo, Japan, National Taiwan Univ.)
	T30-6-1	Flash Flood Hazard Mapping Using Satellite Images and GIS Tools: A case study of the central High Atlas (Morocco). El Bchari Fatima, Barbara Theilen Willige, Abdellatif Souhel
	T30-6-2	Dynamics of lake area on the Qinghai-Tibet plateau from 2000 to 2015 Xianghong Che, Min Feng, Jiping Liu, Yong Wang, Qing Sun
	T30-6-3	GIS-based approach for development of the "natural basis" for thematic mapping Vera Ryzhkova, Michael Korets, Irina Danilova
16:40-18:00		Rethinking Bertin Method 3 (symbology) ······ Conference Room 3 (Plaza Heisei) akashi Morita (Hosei University)
	T33-3-1	Design Issues on Context Based Cartographic Communication using Extended Visual Variables Takashi Morita
	T33-3-2	When marks become graphics. Rediscoreving a forgotten Bertin's fork ? Gilles Rouffineau
	T33-3-3	Effect of Frame Structure on Interpretation of Map Symbols Zhilin Li
16:40-18:00		Maps and Games 2 Uranus (Miraikan) omoyasu Maruyama (Google LLC)
	T41-2-1	Preparation of the Future with Minecraft® on Demand François Lecordix, Sivakavi Kumarasamy, Fernando Da Graca, Sofiane Kriat
	T41-2-2	Coupling a collaborative digital map and a dashboard: an optimal starting point for urban project learning in engineer training? The case of the serious game "Urb'Act" Nathalie Molines, Carine Henriot



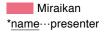
Naoto Yabe

Miraikan *name···presenter

Poster

8:30-18:00		r Session P3
	P3-02	Publication of maps and plans of Jewish settlement from the first half of the 18th century Jiří Drozda, Filip Paulus, Šárka Steinová, Ondřej Böhm
	P3-03	Automatic Georeferencing of Heterogenous Historic and Illustrated Maps Enrique Javier Arriaga-Varela, Toru Takahashi
	P3-04	Historical maps and landscape analysis Vladimir Kusan, <u>Stjepan Husnjak</u> , Tena Birov, Ivona Ziza
	P3-05	Engraved footprints from the past. Retrieving cartographic geohistorical data from the Cassini Carte de France, 1750 - 1789 Bertrand Dumenieu, Julien Chadeyron, Pascal Cristofoli, Julien Perret, Laurence Jolivet, Stéphane Baciocchi
	P3-06	Digital archiving project of paper maps collected for the International Map Exhibition 1980 in Tokyo Hideki Kaji, Ken'Ichi Tsuruoka, Ruochen Si, Min Lu, Masatoshi Arikawa, Takashi Oguchi
	P3-07	
	P3-08	100 years of Carte Rouge – a Hungarian ethnographical map by Pál Teleki Daniel Zoltan Segyevy
	P3-09	Use of 19th century cartographic source materials to study spatial changes of villages in Wielkopolska (Poland) Anna Oliskiewicz Krzywicka
	P3-10	A history of the city written in a map – cartography as the mirror of socio-political events in Gdańsk in the years of 1918-1939 Agnieszka Bień
	P3-11	Exploring the social position of tactile maps in Japan Masahiro Tanaka
	P3-12	Mind maps produced by visual impaired students Luciana Arruda, Carla Cristina Sena
	P3-13	Caveat Emptor: A new form of participatory mapping and its ethical implications for Participatory GIS Koshiro Suzuki
	P3-14	Interactive web mapping of 90 Years of Fire History Across South Australia Joshua Andrew Gore, Stefan Peters
	P3-15	A Report on "Old Map Collection" by Geospatial Information Authority of Japan Kana Hidari, Niina Nakano
	P3-16	Fuzzy Expression of Hand-drawn Paths in We-Map Environment Ru Ru Shen, Hao Wen Yan, Xiao Min Lu, Qin Ke Sun
	P3-17	Mapping Mars's Eastern Valles Marineris Eian Scott Ray
	P3-18	Geo-visualization of antibiotic resistance based on web map service Taekeon Hwang, Kangmin Kim, Chul Sue Hwang, Chang-Jun Cha
	P3-19	The Re-Scheme Project for the Mexican Cartography Plan Cecilia Zuleima Cortina, Leonardo Tun, Shachak Pe'eri
	P3-20	Seafloor Stereo Map of Coastal Areas for Geomorphological Studies Hideaki Goto
	P3-21	The GEBCO and NOAA Chart Adequacy Workshop Cecilia Cortina, Rochelle Wigley, Shachak Pe'eri
	P3-22	Geographically weighted bidimensional regression on the 17th-century map of a castle town in Japan

Thursday, July 18



- P3-23 Streetcar Passenger Flow Maps in Old Tokyo City in 1930 Kazuki Ishikawa, Daichi Nakayama
- P3-24 Creation and analysis of a GIS land-use map for the end of the Edo period in Tokyo Takeshi Noma
- P3-25 Learning Method that Facilitates User Understanding of Changes in the Kyoto Townscape:

 Utilizing a Smartphone Application with the Kyoto City Tram and Bus Photograph Database

 Akira Takahashi, Shumpei Yamamoto, Hirotaka Sato, Naomi Kawasumi, Manabu Inoue,

 Keiji Yano, Asanobu Kitamoto
- P3-26 Assessment of the effectiveness of vegetation cover management in the Mediterranean region: a remote sensing mapping comparison. Example of El Kala National Park, Algeria
- P3-27 Key Technology Research on Quality Inspection and Evaluation of Orthoimage Map Used in China's National Survey

 Yaoling Shang, Zhao Yousong, Ma Wei, Wu Xuan, Wang Jindong, Luo Fujun, Yan Qingaing,
- P3-28 Static Risk Mapping of Forest Fires In the case of the Province of Chefchaouen (Morocco)

 Malak Alasli
- P3-29 Mapping of Geospatial Information on Disasters Predicted to Occur in Wetland Areas of the Shonan Region

Kuniaki Isobe, Toshiro Sugimura

- P3-30 New Authentication Method for Vector Geographic Data Based on Perceptual Hash Zhang Liming, Zhang Xingang
- P3-31 Deformation Monitoring of Landslide Based on Adapted Distributed Scatter Interferometric Synthetic Aperture Radar

Hongguo Jia, Hao Zhang, Wenjing Ren, Bin Yan

- P3-32 The GIS-based approach for the permafrost active layer depth mapping Mikhail A. Korets, Anatoly S. Prokushkin
- P3-33 Analysing and visualizing spatio-temporal landslide patterns
 Daniel Hölbling, Raphael Spiekermann, Andrea Binn, Harley Betts
- P3-34 Simulation and prediction of Shanghai urban spatial change based on random forest and CA-Markov model

Xuewei Dang, Liang Zhou, Xiaoen Li, Haowei Mu, Lei Che, Fuwei Qiao

- P3-35 Spatial differences and pattern evolution of Multi-scale Urban Land between China and India Qinke Sun, Liang Zhou, Xuewei Dang, Bowei Hu, Haowei Mu
- P3-36 Relationships between landslides and land use changes in the Sanbagawa and Mikabo Belts, Shikoku, Japan

Roxanne Lai, Takashi Oguchi

- P3-37 Ecological Change Analysis of Lanzhou City Based on Remote Sensing Ecological Index Huang Yu Han, Yan Hao Wen
- P3-38 Robustness assessment of China's high-speed railway transportation network Zhuo Wang, Haowen Yan, Yuhan Huang, Yazhen Li
- P3-39 Ponds of landuse in Yangmei District and Pingzhen District, Taoyuan City, Taiwan
 Tzu Hui Lin
- P3-40 Simulating impact of over-grazing on grassland degradation using GIS: a case study in the Heihe River Basin, China

Bingyu Wang, Takashi Oguchi, Lin Zhang

- P3-41 Spatial Patterns of Urban Expansion in Chinese Cities
 Jing Yao, Ya Ping Wang, Xiaoxiang Zhang
- P3-42 Disaster risk assessment for urban areas: A GIS flood risk analysis for Luján City (Argentina). Ignacio Agustin Gatti, Takashi Oguchi
- P3-43 Geomorphological analysis of wetland distribution on various spatial scales Natsuki Sasaki, Toshihiko Sugai
- P3-44 Analysis of children's future map drawings in Sapporo City Akio Shiino

Miraikan
Plaza Heisei
*name...presenter

3:30-10:20	T08-1 Generalization Processes
	Is Deep Learning the New Agent for Map Generalization? <u>Guillaume Touya</u> , Xiang Zhang, Imran Lokhat
	Application of Deep Learning for 3D building generalization Yue Wu, Yevgeniya Filippovska, Valentina Schmidt, Martin Kada
	T08-1-3 Automatic Selection Method of Urban Road Network Considering Structural Characteristics Wei Wu, Zhaoting Ma
3:30-10:20	T09-11 Big Data and machine learning (II) Miraikan Hall (Miraikan
	Chair: Bin Jiang (University of Gävle)
	T09-11-1 Automatic crater detection by mining existing crater map Cheng-Zhi Qin, Yan-Wen Wang, Wei-Ming Cheng, A-Xing Zhu
	T09-11-2 Lexical variation in Japanese dialects revisited: Geostatistic and dialectometric analysis Péter Jeszenszky, Yoshinobu Hikosaka, Keiji Yano
	T09-11-3 Spatial Component Models with Artificial Neural Networks for Spatially Constrained Regionalization Michael Govorov, Giedre Beconyte, Gennady Gienko
3:30-10:20	T10-1 T10 GI for Sustainability Mars (Miraikan
	Chair: Alexander Panin (Lomonosov Moscow State University)
	T10-1-1 Spatial Modeling of Disaster Resilience in the Lower Mississippi River Basin Heng Cai
	T10-1-2 Geographic Information and Geo-visualization in support of Disaster Resilience Edward Kurwakumire, Paul Muchechetere, Shelter Kuzhazha, Guy Blanchard Ikokou
3:30-10:20	T11-3 Western Europe Saturn (Miraikan
	Chair: Alastair William Pearson (University of Portsmouth)
	T11-3-1 Kaleidoscope of Swiss Cartography Stefan Raber, Lorenz Hurni
	T11-3-2 Mapping in Belgium in the 19th Century in a wider context Philippe De Maeyer
	T11-3-3 Thematic cartography of Portuguese winegrowing (1850-1952) Mário Gonçalves Fernandes, Helder Trigo Marques
	'Heaping Offa upon Pelion, and Olympus upon Offa': An assessment of the role of model making in the development of relief portrayal from 1780 to 1900. Alastair William Pearson
9:20-10:20	T38-1 Mapping the Environment 1 Conference Room 4+5 (Plaza Heisei
	Chair: Márton Pál (ELTE Eotvos Lorand University)
	T38-1-1 Mapping of Physical Vulnerability in Tiger Habitat Areas: A Case Study of Tiger Corridor of Rajasthan, India Bhanwar Vishvendra Raj Singh, Anjan Sen
	T38-1-2 The visible impacts of human activities constructing hydropower dam on Vietnamese Mekong Delta and conceptual solutions for responses Nhan Nguyrn Huu, Shigeko Haruyama
	T38-1-3 Digital cartography for geoheritage: turning an analogue geotourist map into digital Márton Pál, Gáspár Albert
9:20-10:20	T40-1 Al, Robotics, Autonomous Cars and Mapping 1 ··· Conference Room 1 (Plaza Heisei Chair: Song Gao (University of Wisconsin)
	T40-1-1 Transferring Multiscale Map Styles Using Generative Adversarial Networks Yuhao Kang, Song Gao, Robert E Roth
	T40-1-2 A object detection algorithm based on pyramid Convolutional Neural Networks(CNN) and feature map fusion model Nu Wen
	T40-1-3 Towards Storytelling with Animated Pictorial Map Objects – An Experiment with Convolutional Neural Networks

Friday, July 19



9:20-10:20	T43-1 Maps and society Conference Room 3 (Plaza Heisei) Chair: Koshiro Suzuki (University of Toyama)
	T43-1-1 Treatment of cartography in official classification of fields of sciences and its misuse by the State Educational Inspectorate and the University of Tetova Bashkim Idrizi
	T43-1-2 Connecting users to trusted geospatial information for Europe Michael John Cory
10:50-12:10	SS2 Waldo Tobler memorial session International Conference Hall (Plaza Heisei) Chair: Aileen Buckley (Research Cartographer at Esri, Inc)
	SS2-1 Round table Aileen Buckley, Menno-Jan Kraak, Sara Fabrikant, Timothy Trainor, Harold Moellering
10:50-12:10	T08-2 Shape and multi-scale measures Uranus (Miraikan) Chair: Paulo Raposo (University of Tennessee, Knoxville, USA)
	T08-2-1 Between the Lines: Measuring Areal Displacement in Line Simplification Barry J Kronenfeld, Jiaxin Deng
	Building-network: Concept, generation method and centrality analysis Xiao Wang, Dirk Burghardt
	T08-2-3 Exploring essential variables in the settlement selection for small-scale maps using machine learning Izabela Karsznia, Karolina Sielicka
10:50-12:10	T09-12 Investigating spatial patterns Miraikan Hall (Miraikan) Chair: X.Angela Yao (University of Georgia)
	T09-12-1 Research on the Spatial Distribution Pattern of Producer Service Firms in Urban Harbin Zhao Yang Yang, Liu Ji Ping, Zhang Fu Hao, Liu Meng Meng
	T09-12-2 Exploring spatio-temporal hotspots of land price change with housing transaction data in Seoul Seonga Cho, Gunhak Lee
	Where do taxi trips start and end? Implications For Future Car-sharing For Commuting Pengyu Zhu, Yong-Hong Kuo, Marlon Ives Tanuihusada, Wei Qiang, Jie Wang
	T09-12-4 A spatial analytical approach towards understanding racial residential segregation in Gauteng province (South Africa) Samy Katumba, Inger Fabris-Rotelli, Alfred Stein, Serena Coetzee
10:50-12:10	T11-4 Older Japan Cartography Saturn (Miraikan) Chair: Hirotada Kawamura (Professor Emertus at Yamaguchi Univ.)
	T11-4-1 The national map of Japan complied by the Tokugawa Shogunate Hirotada Kawamura
	T11-4-2 The Revising Process of 'Kaisei Nihon Yochirotei Zenzu (Sekisui-zu) ' Toshikazu Kaida
	T11-4-3 Global influence of the map of Japan produced by Japanese cartographer Sekisui Nagakubo Motohiro Tsujimoto
10:50-12:10	T27-1 Social Applications of Geovisual Analytics Conference Room 2 (Plaza Heisei)
	Chair: Anthony Robinson (The Pennsylvania State University)
	T27-1-1 Visual Analytics for Regional Economic Environment Factors Based on a Dashboard Design Chenyu Zuo, Linfang Ding, Liqiu Meng
	T27-1-2 Reasoning about Socio-Economic Data: A Visual Analytics Approach to Bayesian Network Ekaterina Chuprikova, Liqiu Meng
	T27-1-3 Geovisual analysis of VGI for understanding people's behaviour in relation to multifaceted context
	Natalia Andrienko, Gennady Andrienko, Siming Chen, Dirk Burghardt, Alexander Dunkel, Ross Purves
10:50-12:10	T30-7 GIS, Remote Sensing and Cartographic Theory, Methodology
	and Applications (7)
	T30-7-1 Mapping Anisotropic Landscape for Understanding Underlying Spatial Structure of Air Pollution
	Chen-Hsuan Tu, Tzai-Hung Wen

50

Raimund Schnürer, Cengiz Öztireli, René Sieber, Lorenz Hurni

Miraikan
Plaza Heisei
*name...presenter

	T30-7-2	Remote Sensing and Geospatial Analytics for Sustainable Development Assessment in Urban Areas Xiaojun Yang, Di Shi, Feilin Lai, Shijun Jiang, Ranhao Sun
	T30-7-3	Characterizing Spatial Variations of Urban Growth Patterns in Beijing, China through Spatial Analysis and Geovisualization Ting Liu, Xiaojun Yang
10:50-12:10	T38-2	Mapping the Environment 2 Conference Room 4+5 (Plaza Heisei)
		eata Medynska-Gulij (Adam Mickiewicz University in Poznan)
	T38-2-1	Potential Groundwater Extraction and Piezometric Surface Fluctuations in Puruliya, West Bengal – A GIS based study Devarupa Gupta
	T38-2-2	Wetland Loss in Northeastern Italy Documented by Historical Maps Silvia Elena Piovan, Marco Filippini, Michael Edward Hodgson
	T38-2-3	Statistical maps for comparative visualization of landscape changes for industrial centers from different countries Beata Medyńska-Gulij, Paweł Cybulski, Łukasz Wielebski, Dariusz Lorek, Tymoteusz Horbinsk
10:50-12:10	T40-2	Al, Robotics, Autonomous Cars and Mapping 2 Conference Room 1 (Plaza Heisei)
		alia Elena Varanka (U.S. Geological Survey)
	T40-2-1	Demolished building detection from aerial imagery using deep learning Shu Su, Takahiko Nawata
	T40-2-2	Possibilities of high precision GPS data in autonomous driving Márton Pál, Fanni Vörös, István Elek, Béla Kovács
	T40-2-3	Automated Extraction of Drainage Channels and Roads through Deep Learning Lawrence V Stanislawski, Tyler Brockmeyer, Ethan Shavers
	T40-2-4	Scoping a vocabulary for spatial relation properties Dalia Elena Varanka
10:50-12:10	T43-2	Miscellaneous maps (1) Conference Room 3 (Plaza Heisei)
	Chair: Yo	oshiki Wakabayashi (Tokyo Metropolitan University)
	T43-2-1	Long term archiving orienteering maps project in Slovenia Dušan Petrovič
	T43-2-2	The role of disease maps in influenza epidemiological surveillance in Japan Tomohiko Arahori
	T43-2-3	Questionnaire Survey about the Reasons of Young People Migrating to the Tsunami-hit Area Kayo Okabe, Mayumi Dan, Chikako Nakayama
	T43-2-4	Seeing the Night Sky Colin G. Flynn, Matthew T. Rice
13:30-14:30		te Presentation 4 International Conference Hall (Plaza Heisei)
	Eric Gur	
14:50-16:10		Generalization in Practice
	T08-3-1	CartAGen: an Open Source Research Platform for Map Generalization Guillaume Touya, Imran Lokhat, Cécile Duchêne
	T08-3-2	Real-time Cartographic Generalisation: Risk Management Maps Case Study Karel Stanek, Petr Silhak
	T08-3-3	A Parallel Method for Accelerating Visualization for Vector Tiles Wei Hu, Lin Li, Chao Wu, Hang Zhang, Haihong Zhu
14:50-16:10		Terrian analysis, modeling, and visualizaiton Miraikan Hall (Miraikan) ei Zou (Texas A&M University)
		Density maps of geophysical study as a new type of integrated characteristic of geophysical fields in atlases Dmitriy Sergeevich Loginov, Sergey Anatolyevich Krylov
	T09-13-2	Geographical Scene Reconstruction and Application of Ancient Site with Fused Multi-source Data Lin Yang, Jiangwei Shen, Fangzihao Zheng

Friday, July 19

Miraikan
Plaza Heisei
*name...presenter

11.50.10.10	T44 E	Janes and Kanas in 40th Centum
14:50-16:10		Japan and Korea in 19th Century Saturn (Miraikan) hosuke Hosoi (Cartographic Information Office)
	111-5-1	An Analysis on the Shape Changes of the Korean Peninsula on the British Charts of the 19th Century and Identification of Factors that Influence the Changes Jong Geun Kim
	T11-5-2	Japan's Most Famous Surveyor: Ino Tadataka and His Iconic 1821 Map of Japan John Francis Brock
	T11-5-3	Restorement of the early 19th century's geomagnetic declinations in Japan, from Tadataka Inoh's survey azimuth ledger. Motohiro Tsujumoto, Akitoshi Omotani
	T11-5-4	Modernization of Topographic Mapping by Japan Meiji Government - Introduction of French Army Mapping Technology and afterwards - Shosuke Hosoi
14:50-16:10	T14-1	National and Local Mapping Innitiatives Mercury (Miraikan)
	Chair: M	lelissa Ann West (Member of NZ Cartographic Society)
	T14-1-1	BDIG: Continuous updating for National Geospatial Information Databases in National Geographic Institute of Spain. Gonzalo Moreno, Francisco Mariño, Alfonso Marín, Pablo Barreira, Francisco Javier González-Matesanz, Pilar Sánchez Órtiz
	T14-1-2	How do the Swiss produce their New National Map Series? Mark Dominic Wigley
	T14-1-3	Mapping New Zealand 2025 – A National Perspective Karl Baker, Roger Carman
14:50-16:10		Map Projections Knowledge
		A Semantic Representation of Map Projections Knowledge E. Lynn Usery
	T15-1-2	Map Projection Article on Wikipedia Miljenko Lapaine
	T15-1-3	Harmonization of different type of coordinate systems used for North Macedonian official spatial data Bashkim Idrizi
14:50-16:10		Design & Computation in Geovisualization · · · Conference Room 2 (Plaza Heisei) rzu Coltekin (University of Applied Sciences and Arts, Northwestern Switzerland)
		On the relevance of cartography — An interaction design perspective Sebastian Meier, Jordi Tost, Frank Heidmann
	T27-2-2	Given the problem of projection, are heat maps an oxymoron? Daniel Strebe
	T27-2-3	The Levenshtein distance as a measure of mirror symmetry and homogeneity for binary digital patterns Godfried Theodore Toussaint
14:50-16:10	T30-8	GIS, Remote Sensing and Cartographic Theory, Methodology and Applications (8)
	Chair: Ta	zai-Hung Wen and Takashi Oguchi (National Taiwan Univ., Univ. Tokyo, Japan)
	T30-8-1	Delineating urban functional regions by considering interaction cohesiveness and function diversity Fei-Ying Felix Kuo, Tzai-Hung Wen
	T30-8-2	An investigation of geographic object based image analysis (GEOBIA) for human settlement detection in South Africa <u>Luncedo Ngcofe</u> , Nale Mudau
	T30-8-3	Understanding the Process of Geospatial Reasoning: Evidences from an Eye-Tracking Experiment Tzai-Hung Wen, Hao-Yu Liao
	T30-8-4	
	100-0-4	Irina Lurie, Ali Alyautdinov, <u>Elena Prokhorova</u> , Vladinir Semin

Miraikan
Plaza Heisei
*name...presenter

14:50-16:10	T32a-1 Mapping cities (1)
	Chair: Naoto Yabe (Tokyo Metropolitan University)
	T32a-1-1 Visualising a comparison of simulated urban heat islands: a case study of two Slovakian cities <u>Jan Feranec</u> , Juraj Holec, Pavel Stastný, Daniel Szatmári, Monika Kopecká
	T32a-1-2 Interactive 3D Time-Integrated Solar Shadow Maps Georg Molzer, Florian Ledermann
	T32a-1-3 Is the neighbourhood a level suited to the thermal evaluation of energy loss from buildings? Nathalie Molines, Eduard Antaluca, Fabien Lamarque
14:50-16:10	T37-1 SDGs and Cartography 1 (concept) Conference Room 1 (Plaza Heisei) Chair: Ayako Kagawa (United Nations)
	T37-1-1 A Sustainable world with cartography Ayako Kagawa, Kyoung-Soo Eom
	T37-1-2 Seeing the UN Sustainable Development Goals through Maps Menno-Jan Kraak, Britta Ricker, Rob Roth
	T37-1-3 SDG Viz: A Web-based System for Visualizing Sustainable Development Indicators Xinyu Gong
	T37-1-4 Employing GIS towards shaping a smart and sustainable future: a brief policy survey of global and Taiwan's efforts Chih-Wei Chen, Ching-Yi Lin, Chine-Hung Tung, Hsiung-Ming Liao, Jr-Jie Jang, Kun-Chi Lai, Meng-Ying Li, Yin-Ling Huang
14:50-16:10	T38-3 Mapping the Environment 3 Conference Room 4+5 (Plaza Heisei)
	Chair: Abdul Rauf Abdul Rasam (Universiti Teknologi)
	Tas-3-1 The transition process of aerosol distribution state with spatio-temporal analysis based on MODIS product Su Wei Qing, Zhang Hong, Chen Li Lon
	T38-3-2 Examination of car navigation systems and UX designs – suggestion for a new interface Fanni Vörös, Zoltán Tompos, Béla Kovács
	T38-3-3 Disease Mapping and Spatial Landscape Characterization of Tuberculosis Ecology in Malaysia Abdul Rauf Abdul Rasam, Noresah Mohd Shariff
14:50-16:10	T43-3 Miscellaneous maps (2) Conference Room 3 (Plaza Heisei)
	Chair: Yoshiki Wakabayashi (Tokyo Metropolitan University)
	T43-3-1 Geospatial Distribution and Accessibility of Primary and Secondary Schools: A case of Abbottabad City, Pakistan Neema Simon Sumari, Hashir Tanveer, Zhenfeng Shao, Ernest Simon Kira
	T43-3-2 Bayesian Geographical Multi-Dimensional Scaling Hayato Nishi, Yasushi Asami
	T43-3-3 A missing link in cartographic visualization? A case study of "heat maps" effectiveness Tomasz Panecki, Wojciech Pokojski
	T43-3-4 Exploring Spatiotemporal Characteristics in the Twitter Data Using Topic Modelling Techniques Young-Hoon Kim, Hyun Jee Woo
16:40-18:00	T08-4 Scale issues in Visualization Uranus (Miraikan)
	Chair: Guillaume Touya (LASTIG, IGN France)
	T08-4-1 Focus+Context Map Labeling with Optimized Clutter Reduction Benjamin Niedermann, Jan-Henrik Haunert
	T08-4-2 Automatic tactile thematic map generation: research agenda and possible solutions Jakub Wabinski, Albina Moscicka
	T08-4-3 A Self-Adaptive Method of Multi-scale POI Visualization in Indoor Map Yi Xiao, Tinghua Ai, Mengying Jiang, Chen Weng, Miqi Wang
	T08-4-4 Conceptual framework for enhancing visual change point analysis in generalized multi-temporal displays Jochen Schiewe

Friday, July 19



16:40-18:00	T11-6 Surveying and Mapping Saturn (Miraikan) Chair: David Fairbairn (Newcastle University)
	T11-6-1 Advancing Reconnaissance and Valorisation: Map Series of German South West Africa (Namibia), 1892-1918 Imre Demhardt
	The bicycle at the end of the 19th century: An instrument for land surveying and mapping Tristan Thielmann
	T11-6-3 Database of Historical Atlases: An Interactive Web Application Petra Jílková, Jiří Cajthaml
	T11-6-4 Reconstructing the lost contours of Charles Hutton Karen Rann, David Fairbairn, Ella Southern
16:40-18:00	T14-2 Map Production Technologies, Management and Certification · · · Mercury (Miraikan) Chair: Peter Kunz (Federal Agency for Cartography and Geodesy (BKG))
	T14-2-1 Multiscale cartographic visualization of harmonized datasets Peter Kunz, Joachim Bobrich
	T14-2-2 Technology research on Public welfare map adaptively and quickly producting Zhu Xiu Li, Zhao Yong, Liu Wan Zeng, Wu Chen Chen, Wang Zhongxiang
	T14-2-3 Certificates for High-Quality Cartographic Products <u>Temenoujka Bandrova</u> , Miljenko Lapaine, Silvia Marinova
	T14-2-4 An Algorithm of Automatic Administrative Region Index Map Generation for National-level Map Production
16:40-18:00	Ruolei Wang, Jianjun Liu, Zhao Li, Jun Zhang T15-2 Map Projections Characteristics
10110 10100	Chair: E. Lynn Usery (U.S. Geological Survey)
	T15-2-1 The Equal Earth Projection: Distortion Characteristics, Adoption, and (Social) Media Impact Bojan Śavrič, Bernhard Jenny, Tom Patterson
	T15-2-2 Polar and Equatorial Aspects of Map Projections? Miljenko Lapaine, Nedjeljko Frančula
16:40-18:00	T27-3 Visualizing Flows & 3D Geovisualization · · · Conference Room 2 (Plaza Heisei) Chair: Paulo Raposo (The University of Tenessee)
	T27-3-1 Creating Maps of Artificial Spaces for Exploring Trajectories Gennady Andrienko, Natalia Andrienko
	T27-3-2 Workflow for 3D geovisualization of the data obtained with the use of Unmanned Aerial Vehicle in Augmented Reality <u>Łukasz Halik</u> , Maciej Smaczyński, Beata Medyńska-Gulij
	T27-3-3 Geovisualization of complex origin-destination flow maps using Discrete Global Grid Systems Paulo Raposo
	T27-3-4 Using Focus + Context Techniques to Visualize Building Information Model in virtual Geo- Environment Shen Ying, Chengpeng Li, Weiyang Li, Naibin Chen, Zhigang Zhao
16:40-18:00	T30-9 GIS, Remote Sensing and Cartographic Theory, Methodology and Applications (9) Innovation Hall (Miraikan)
	Chair: Tzai-Hung Wen and Takashi Oguchi (National Taiwan Univ., Univ. Tokyo, Japan)
	T30-9-1 Detecting land cover change using Sentinel-2 Koji Osumi
	T30-9-2 The visualization of the use of land on the basis of the dynamics of the pedestrian movement from the interval UAV imaging Maciej Smaczyński, Beata Medynska-Gulij, Łukasz Halik
	T30-9-3 Method of Elaboration of Detailed Existing Land Use (ELU) Map of Poland Dariusz Ryszard Dukaczewski
	T30-9-4 The application of GIS in railway heritage management: the case of Yunnan-Vietnam Railway Kun Sang, Silvia Elena Piovan

Miraikan
Plaza Heisei
*name...presenter

16:40-18:00	T32a-2 Mapping cities (2)			
	T32a-2-1	Automated Generation of Schematic Network Maps with Preservation of Main Structures <u>Tian Lan</u> , Zhilin Li		
	T32a-2-2	Multivariate thematic mapping using fractal glyphs Antoni Moore, Bin Jiang		
	T32a-2-3	Measuring the Street Layout Orientation Entropy of Cities in the Philippines Homer Marquez Pagkalinawan		
	T32a-2-4	The Use of Cartometric and Participatory Methods for Evaluating Regional Boundaries in Kaligesing Sub-district, Purworejo, Indonesia Sudaryatno, Bagus Wiratmoko, Raden Ramadhani Yuda		
16:40-18:00		SDGs and Cartography 2 (discussion) · · · · · Conference Room 1 (Plaza Heisei) enno-Jan Kraak (University of Twente)		
	T37-2-1	Sustainable Development Goals and Visualizing Small Island Developing States Jessica Gosling-Goldsmith, Britta Ricker, Menno Jan Kraak		
	T37-2-2	Alternate thematic maps to visualize United Nations Sustainable Development Goal indicator data Natasha Pirani, <u>Britta Ricker</u> , Menno Jan Kraak		
16:40-18:00		Mapping geospatial data · · · · Conference Room 3 (Plaza Heisei) aori Ito (Tokyo University of Science)		
	T43-4-1	Giving life to the map can save more lives. Wildfire scenario with interoperable simulations. Walter David, Francesco Giannino, Duncan Heathfield, Antony Hubervic, Attila Aknai, Athanasios Sfetsos, Silvia Elena Piovan		
	T43-4-2	GIS-based hillshade representation combined with relative relief as pseudo shade to enhance micro-topography Keiko Suzuki, Go Ishikawa		
	T43-4-3	Towards a new face for Planetary Maps: Design and Web-based Implementation of Planetary Basemaps Andrea Nass, Nicolas Manaud, Stephan Van Gasselt, Trent Hare		
	T43-4-4	Estimation of three dimensional structure of forest and development of roots of trees using LiDAR data Mamoru Koarai, Akane Rarikiyo, Wataru Watanabe		

Friday, July 19

Miraikan *<u>name</u>...presenter

Poster

8:30-18:00		r Session P4 Jupiter (Miraikan)
	P4-01	Curve Generalization Algorithm Based on Area of Bends using Head/tail Breaks Hangyu Wang, Haowen Yan
	P4-02	Quality assessment of topographic data automatic map generalization from scale 1:10 000 to 1:50 000
		Luo Fu Jun, Zhao You Song, Ma Xu, Wu Xua
	P4-03	Deriving Multiple Representation Database: A Model Generalisation Approach <u>Jagadish Boodala</u> , Onkar Dikshit, Nagarajan Balasubramanian
	P4-04	Incremental Updating Information Extraction and Topology Conflict Detection Method for Updating Road Network <u>Jianchen Zhang</u> , Heying Li
	P4-05	Proposition of a Schematization Plugin for QGIS <u>Luciene Stamato Delazari</u> , Isadora Barioni
	P4-06	Dot Symbol Auto filling Method for Land use Areas in Cartgraphic Representation Yong Yin, Chengcheng Zhana
	P4-07	Spatial Analysis to Identify Factors Affecting Residential Land Prices in Disaster Areas Keiko Inagaki, Satoru Sadohara
	P4-08	From walkability to bikeability: A GIS based analysis of integrating bike sharing service in Tokyo TOD system
		<u>Tianqi Xia</u> , Xiaoya Song, Xuan Song, Min Lu, Shuzhe Huang, Ryosuke Shibasaki, Kyoung-Sook Kim
	P4-09	Design of cooperative update mechanism of national geographic conditions monitoring and basic surveying and mapping <u>Luo Fu Jun</u> , Zhao You Song
	P4-10	LevelFilesSet: An efficient Data Structure for Scalable Web Tiled Map Management Systems Menelaos Kotsollaris, William Liu, Emmanuel Stefanakis, Yun Zhang
	P4-11	Rapid Mapping for German Federal Authorities Karsten Schmidt, Marian Graumann, Joachim Bobric
	P4-12	Research on Event-based Geospatial Data Updating Zhao Zhou
	P4-13	The evolution of spatial structure of China railway network in the past century Yalan Bai
	P4-14	Map Production Supporting Activities of Digitalization and Al Markus Jobst, Georg Gartner
	P4-15	The definition of scale series for atlas maps depending on the density of mapped objects Gleb Igorevich Zagrebin, Sergey Anatolyevich Krylov
	P4-16	Research and implementation of big data visualization based on WebGIS Lu Wen Juan, Aiguo Liu, Chengcheng Zhang
	P4-17	Visual analysis of ICC themes and topics from 2009 to 2019 Li Jing, Liu Hai Yan, Kang Lei
	P4-18	Table cartogram generation as an optimization problem Mao Li, Ryo inoue
	P4-19	Mapping urban greenery to create the optimal cooling effect model against solar radiation under the conditions of a smart city <u>Vladimír Sedlák, Katarína Onačillová, Michal Gallay, Jaroslav Hofierka, Ján Kaňuk,</u> Ján Šašak, Jozef Šupinský
	P4-20	Social climate of cities as a factor of economic growth (on the example of the city of Kerch) Alexander Borisovich Zaitsev, Lazareva I.V., Melnikova I.V.

56

P4-21 Mapping the hot and cold spots of spatial change in Tokyo following the bubble economy period Ryo Koizumi, Yoshiki Wakabayashi

P4-22 Mapping Gentrification in Little Tokyo, Los Angeles: Using Geographic Information System (GIS)
Analytical Tools
Saki Nakashima

International Cartographic Conference

ICC • 2 0 1 9

Friday, July 19



P4-23	Automated Extraction of Driving Lines from Mobile Laser Scanning Point Clouds Lingfei Ma, Tianyu Wu, Ying Li, Jonathan Li, Yiping Chen, Michael Chapman
P4-24	A Study on the Distribution of Foreign-Female-Isolated Areas in Japan Kohei Okamoto, Masatoshi Morita
P4-25	Los Angeles Homelessness and the Access to Water, Sanitation, and Hygiene (WaSH) Lourdes Johanna Avelar, Yao-Yi Chiang, Robert O. Vos, Jose Rico, Yanyi Qian, Xiaozhe Yin, Kate Vavra-Musser
P4-26	Effect of Land tenure change on Land use in Machakos County, Kenya Mary Wamuyu Baaru, Charles Karanja Gachene
P4-27	Stereo RGB-D indoor mapping with precise stream fusing strategy Shengjun Tang, Weixi Wang, Xiaoming Li, Zhilu Yuan
P4-28	Mapping of reforestation progress in Chilean National Park Torres del Paine Italo Marquez, Guido Staub
P4-29	Mapping of the maritime jurisdiction for Arctic Navigation Haiyan Liu, Xiaoping Pang
P4-30	Surface and Volume Variation Determination of Laguna de Laja (Chile) since 2007 Esteban Fernandez, Guido Staub
P4-31	Utilizing the Road Mark Training Set from Ground-Based Mapping System to Airborne Imagery in Deep Learning Framework <u>Tee-Ann Teo</u>
P4-32	There is no Kashubia without Kashubians - maps as sources in historical research of folk culture Agnieszka Małek
P4-33	Map Usage on Smartphones and Acquisition of Spatial Knowledge Noriko Shingaki
P4-34	The Spatial-temporal Variation of Precipitation and Temperature in Xinjiang in Recent 50 Years Wang Yu Zhu, Yan Hao Wen, Wang Xiao Ping, Wang Zhuo

58

International Cartographic Conference

Commission Business Meeting

ICC • 2 0 1 9

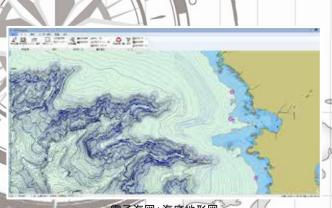
Code	Commission	Date	Time	Venue	Room
B01	Art and Cartography	Tue 16th July	12:10-13:30	Miraikan	Saturn
B02	Atlases	Tue 16th July	12:10-13:30	Miraikan	Innovation Hall
B03	Cartgraphic Heritage into the Degital	Thu 18th July	12:10-13:30	Miraikan	Uranus
B04	Cartography and Children	Tue 16th July	12:10-13:30	Miraikan	Mars
B05	Cartography in Early Warning and Crisis Management	Tue 16th July	12:10-13:30	Miraikan	Venus
B06	Cognitive Issues in Geographic Information Visualization	Tue 16th July	12:10-13:30	Plaza Heisei	Conference Room 2
B07	Education and Training	Wed 17th July	12:10-13:30	Miraikan	Venus
B08	Generalisation and Multiple Representation	Fri 19th July	12:10-13:30	Miraikan	Uranus
B09	Geospatial Analysis and Modeling	Thu 18th July	12:10-13:30	Miraikan	Miraikan Hall
B10	GI for Sustainability	Fri 19th July	12:10-13:30	Miraikan	Mars
B11	History of Cartography	Fri 19th July	12:10-13:30	Miraikan	Saturn
B12	Location Based Services	Tue 16th July	12:10-13:30	Miraikan	Uranus
B14	Map Production and Geoinformation Management	Wed 17th July	12:10-13:30	Miraikan	Uranus
B15	Map Projections	Fri 19th July	12:10-13:30	Miraikan	Innovation Hall
B16	Maps and Graphics for Blind and Partially Sighted People	Thu 18th July	12:10-13:30	Miraikan	Mercury
B17	Maps and the Internet	Thu 18th July	12:10-13:30	Plaza Heisei	Conference Room 1
B18	Mountain Cartography	Wed 17th July	12:10-13:30	Miraikan	Mars
B19	Open Source Geospatial Technologies	Wed 17th July	12:10-13:30	Miraikan	Mercury
B20	Planetary Cartography	Fri 19th July	12:10-13:30	Miraikan	Mercury
B21	SDI and Standards	Thu 18th July	12:10-13:30	Miraikan	Saturn
B22	Sensor-driven Mapping	Fri 19th July	12:10-13:30	Miraikan	Venus
B23	Topographic Mapping	Wed 17th July	12:10-13:30	Miraikan	Saturn
B24	Toponymy	Tue 16th July	12:10-13:30	Miraikan	Mercury
B25	Ubiquitous Mapping, Spatial DB and IoT-Based Systems	Tue 16th July	12:10-13:30	Plaza Heisei	Conference Room 1
B26	Use, User and Usability Issues	Thu 18th July	12:10-13:30	Plaza Heisei	Conference Room 2
B27	Visual Analytics	Fri 19th July	12:10-13:30	Plaza Heisei	Conference Room 2
B28	Marine Cartography	Thu 18th July	12:10-13:30	Miraikan	Venus
B99	Geospatial Semantics	Thu 18th July	12:10-13:30	Miraikan	Mars





ChartRescue

Electronic Chart System





電子海図+海底地形図

自船航跡の表示(ヘッドアップ)

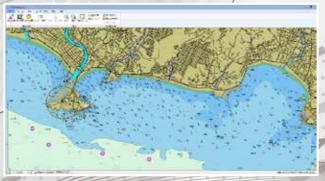
Windowsで使える電子海図利用支援システム

直感的な操作により電子海図(ENC:Electronic Navigational Chart)の 表示や位置検索ができることはもちろん、電子海底地形図や国土基本情報、 電子地形図など様々な種類の地図を重畳表示することができます。

また、地図上には線・塗りつぶし・円・円弧などの図形や文字を簡単かつ 自在に作成・配置でき、ユーザー独自の情報を作成することができます。 ナビゲーション機能も備えており、大型船での補助システムとして利用す ることができるほか、オプションでAISデータや気象海象データを取り扱 うこともできる、海上陸上どちらでも使えるシステムです。

電子海図の表示は電子海図形式および紙海図形式に対応しています





電子海図+電子地形図+ユーザー作成図形



日本総合システム株式会社

Nippon Sogo Systems, Inc.

〒112-0004 東京都文京区後楽1-7-27 後楽鹿島ビル TEL: 03-5805-3620 FAX: 03-5805-3684 URL: https://www.nssys.co.jp






Cartography and Geographic Information Science

Cartography and Geographic Information Science (CaGIS) is the official publication of the Cartography and Geographic Information Society. The Society supports research, education, and practices that improve the understanding, creation, analysis, and use of maps and geographic information.

The CaGIS journal implements the objectives of the Society by publishing authoritative peer-reviewed articles that report on innovative research in cartography and geographic information science.

www.tandfonline.com/TCAG



International Journal of Cartography

International Journal of Cartography (IJC) is the official flagship journal of the International Cartographic Association (ICA) which is a much needed research outlet concentrating on the map as a form of communication about the world, and aims to promote research in the fields of cartography and GI Science. The journal encompasses a wide range of topic including: spatial modelling, visualization, analysis and planning; theoretical GI Science including geospatial ontologies and semantics; maritime, environmental and urban GIS, remote sensing and photogrammetry; cognitive-based GIS and cartography: modelling of navigation knowledge and landscape perception in urban spaces and built environments; historical maps; art and cartography; topography.

www.tandfonline.com/TICA



The Cartographic Journal

The Cartographic Journal (first published in 1964) is an established peer reviewed journal of record and comment containing authoritative articles and international papers on all aspects of cartography, the science and technology of presenting, communicating and analysing spatial relationships by means of maps and other geographical representations of the Earth's surface. This includes coverage of related technologies where appropriate, for example, remote sensing, geographical information systems (GIS), the internet and global positioning systems. The Journal also publishes articles on social, political and historical aspects of cartography.

www.tandfonline.com/YCAI

